


This document was created from the scanned original by <u>Jacques Servin</u>. See also:

Daniel Burnham's 1909 Plan for Chicago



D

Preface

The Association for the Improvement and Adornment of San Francisco was formed on the fifteenth of January, 1904, by the following gentlemen: Messrs. James D. Phelan, E. R. Taylor, William Greer Harrison, E. W. Hopkins, Henry J. Crocker, Leon Sloss, Charles E. Green, Allan Polloki Thomas M'Caleb, R. J. Taussig, A. H. Payson, Walter S. Martin, L. M. King, Fred Patek, John Partridge, N. B. Greensfelder, T. Cary Friedlander, William G. Irwin, W. A. Bissell, Herbert E. Law, Willis E. Davis, E. O. McCormick, P. N. Lilienthal, Frank J. Symmes, J. W. Byrne and F. W. Dohrmann.

These few gentlemen comprised the original membership, and out of their number the following officers were elected: James D. Phelan, president; William G. Irwin, vice-president; Leon Sloss, treasurer; and with them on the board of directors were Herbert E. Law, William Greer Harrison, Thomas Magee, Allan Pollok, R. B. Hale and T. C. Friedlander.-Thomas M'Caleb acted as the secretary. Today there is a membership of over four hundred, and to the board of directors R. J. Taussig, Bruce Porter, Captain R.H. Fletcher and P. N. Lilienthal have since been added. The association is incorporated.

The main objects of the association are to promote in every practical way the beautifying of the streets, public buildings, parks, squares and places of San Francisco; to bring to the attention of the officials and the people of the city the best methods for instituting artistic municipal betterments; to stimulate the sentiment of civic pride in the improvement and care of private property; to suggest quasi-public enterprises, and, in short, to make San Francisco a more agreeable city in which to live. Finally, to discover and indicate the ways and means by which all these results may be best attained.

Shortly after the organization was perfected the board of directors adopted a programme of procedure, which might be considered a practical guide for the work the association had in view. First, in order to insure united action on the part of auxiliary societies upon all matters affecting the common interests, an advisory council has been formed. It consists of the board of directors of the association, together with two delegates from auxiliary societies, such as the Out-Door Art League and the California Chapter of the American Institute of Architects.

As a preliminary step to the association's purposes, D. H. Burnham, the eminent architect, was invited to direct and execute a practical and comprehensive plan for the improvement and adornment of the city, similar to the plans prepared under his direction for Washington, Cleveland, Chicago and Manila.

Mr. Burnham accepted the task, giving his services gratuitously, the association paying the expenses incidental to the work and the salaries of his subordinates. At his request a bungalow was built on a spur of Twin Peaks, Willis Polk being the architect. At this point of vantage, selected to command the panorama of the city and to permit uninterrupted study, the work was begun on September 20, 1904.

Report of D. H. Burnham

THE PROBLEM

It is proposed to make a comprehensive plan of San Francisco, based upon the present streets, parks and other public places and grounds, which shall interfere as little as possible with the rectangular street system of the city.

SCOPE

The scope of this report is general. It covers such subjects as the direction and length of all the proposed streets, parkways and boulevards; the size and location of proposed *Places*, round points and playgrounds; the size, location and broad treatment of proposed parks; and closes with general recommendations. It is not the province of a report of this kind to indicate the exact details very closely.

It is not to be supposed that all the work indicated can or ought to be carried out at once, or even in the near future. A plan beautiful and comprehensive enough for San Francisco can only be executed by degrees, as the growth of the community demands and as its financial ability allows.

The plan is so devised that the execution of each part will contribute to the final result. That result will combine convenience and beauty in the greatest possible degree.

A scheme of parks, streets and public grounds for a city, in order to be at once comprehensive and practical, should take into account the public purse of today and embrace those things that can be immediately carried into effect, but should in no wise limit itself to these. It should be designed not only for the present, but for all time to come.

While prudence holds up a warning finger, we must not forget what San Francisco has become in fifty years and what it is still further destined to become. Population and wealth are rapidly increasing, culture is advancing. The city looks toward

a sure future wherein it will possess in inhabitants and money many times what it has now. It follows that we must not found the scheme on what the city is, so much as on what it is to be. We must remember that a meager plan will fall short of perfect achievement, while a great one will yield large results, even if it is never fully realized.

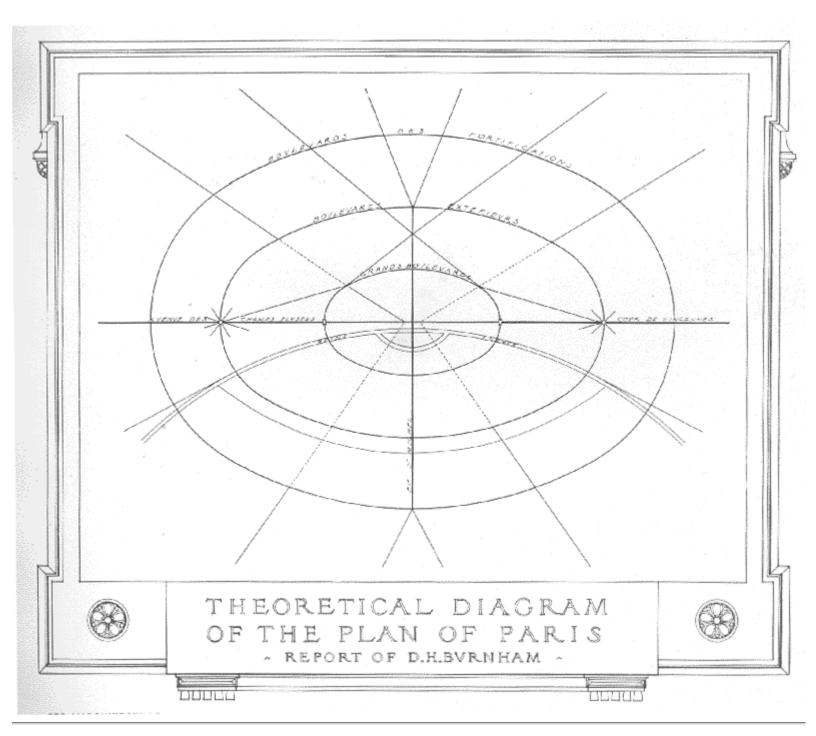
Our purpose, therefore, must be to stop at no line within the limits of practicability. Our scope must embrace the possibilities of development of the next fifty years.

A city plan must ever deal mainly with the direction and width of its streets. The streets of San Francisco are laid out at right angles and with little regard for grades and other physical difficulties. It may be impossible to overcome all the embarrassments arising from this condition, but certainly we can lessen them materially.

The difficulty may largely be conquered by girdling the city with a boulevard--a method of facilitating communication which is by no means new. To this embracing highway all streets lead, and access may be had from any one of them to another lying in a distant section by going out to this engirdling boulevard and following it until the street sought opens into it. This method of communication, enabling one to avoid the congested districts, is a delightful one, although not so direct and useful as the diagonal streets within the city, which will be particularly described hereafter.

This boulevard should be a broad, dignified and continuous driveway skirting the water edge and passing completely around the city. There are several streets and parkways already in use that may become parts of it; the others should be undertaken at an early date, because there is no work to be done on the thoroughfares of San Francisco that will yield greater immediate and lasting results.

To open all the diagonal streets proposed in the plan will be the work of a generation, as was the case in Paris, but once the outer encircling driveway is established, these diagonals will follow, affording direct and satisfactory access to it from the various centers.



General Theory of the City

[Overall map I1, Perspective from East I2, actual San Francisco I3]

A study of the cities of the Old World develops the fact that the finest examples--Paris, Berlin, Vienna, Moscow and London--consist of a number of concentric rings separated by boulevards. The smallest of these rings, enclosing the Civic Center--that portion of the city which plays the most important part in civic life--is located at or near the geographical center.

The accompanying diagram, No. 1, shows at a glance this type of city.

THE PERIMETER OF DISTRIBUTION

From this inner circuit boulevard, run diagonal arteries to every section of the city and far into the surrounding country.

Intersecting in the first place the periphery, or outer wall, they traverse in succession the various circuit boulevards, which represent in themselves the successive stages of the city's growth, and finally reach the center or group of centers which, in a measure, they traverse to connect with one another and form continuous arteries from one side of the city to the other.*

It is on this study that the proposed system of circulation for a larger and greater San Francisco is based. Experience shows that the radial arteries should be many, and that the inner circuit from which they start should be small in radius. This circuit has been named the perimeter of distribution. It surrounds the center which the radial arteries traverse (which may be termed the center of circulation), and in conjunction with this it forms the Civic Center.

*See article by M. Eugène Hénard in L'Architecture, Nos. 14, 15 and 16, 1905.

THE CIVIC CENTER [map I4, aerial view I5]

In a city as large as San Francisco is destined to be no central *Place* will be adequate for the grouping of the public buildings.† The Civic Center will, therefore, develop around the center in the form of a number of sub-centers having for location the intersection of the radial arteries with the perimeter of distribution. At each of these intersections there should be a public *Place*.

Unlike the cities above mentioned, whose communications with the surrounding country are evenly divided among their radial arteries, San Francisco, situated as it is at the extremity of a peninsula, has a water-front for its periphery on three sides. The eastern shore receives supplies from the surrounding country by water, and communicates with the center by means of radial arteries, just as the northern and western sections do. Once the western section is built up, however, the city can develop only in one direction—toward the south, and as far as land communication goes, has but three arteries for supplies from the southern country and for circulation from the city to the suburbs and the country beyond.

†The suggestion which has been made to acquire the land between City Hall Avenue and Market Street for a public *Place*, would involve enormous expense, and would break the continuity of the great business artery for 1,500 feet.

MISSION BOULEVARD

Of these the most important artery will be, must be, the proposed Mission Boulevard and its continuation, the Camino Real, the backbone of development to the south. It is proposed that this shall reach the Civic Center as directly as possible (which it does, as shown on the plan, by passing through the future center of the Mission), and to build it of dimensions corresponding to its future importance. This is readily seen by a comparison with the radial arteries to the country of the above mentioned cities, for which it is virtually the unique substitute.

RELATION OF THE CIVIC CENTER TO THE FINANCIAL AND MANUFACTURING DISTRICTS

The Civic Center thus described is one of administration, education, amusement and shopping of the finer order. There are two other sections of the city which may be regarded as centers--the financial district, in the vicinity of California and Sansome streets, and the manufacturing district, south of Market street. These are closely related to each other and to the Civic Center. They communicate with the Civic Center, the former by means of Market street, the latter by the Panhandle extension south of Market; and with each other by means of Sansome street extended south of Market.

San Francisco can possess the innermost and outermost boulevards mentioned above. The former is the perimeter of distribution; the latter, the periphery, can easily be developed as a boulevard. But the intermediary circuit boulevards, if carried in a concentric form, would be impracticable, owing to the hills. They are therefore replaced, as suggested in the plan, by a series of contour roads circumscribing the hills, connected with each other on the level ground by arteries (for the most part parkways), with which they form an irregular chain concentric to the inner perimeter, as complete as the topography will allow.

ELEMENTS OF THE CITY--ADMINISTRATIVE AND EDUCATIONAL

The city may be divided into the following elements: lst--Administrative and Educational; 2nd--Economical; 3rd--Residential.

lst-This is the real being of the city proper; all else should contribute to its honor and maintenance. In its national character it guarantees the city's relation to the country and in its civic character to the citizens.

This center comprises,

Firstly: Those structures devoted to the interests of matters administrative, of national, municipal, judicial and educational character, grouped in proper relation to one another:

City Hall.

Court of justice.

Custom House.

Appraisers' Building.

State Building.

U.S. Government Building and Postoffice.

Secondly: Those structures, public or private, of monumental character and of great civic interest relating to matters literary, musical, esthetic, expositional, professional or religious:

Library.

Opera House.

Concert Hall.

Municipal Theater.

Academy of Art.

Technical and Industrial School.

Museum of Art.

Museum of Natural History.

Academy of Music.

Exhibition Hall.

Assembly Hall.

These buildings, composed in esthetic and economic relation, should face on the avenue forming the perimeter of distribution, and on the radial arteries within, and in particular on the public *Places* formed by their intersection and should have on all sides extensive settings contributing to public rest and recreation and adapted to celebrations, fêtes, etc.

Both groups, relating directly to the spacious *Place*, the heart of the city's circulation, and removed from the direct flow and press of business, will gain in repose and strengthen the public sense of the dignity and responsibility of citizenship.

A grand vestibule to the city should be placed on the chief radial line from this Piticc. This will be the Union Railway Station. That some elements of the Civic Center thus formed should constitute in themselves a separate group:

Postoffice,

Custom House,

Court House,

Appraisers' Building, etc.,

may be expedient or desirable, if not imperative. It should, however, be in as direct communication as possible with the administrative group.

It is desirable that theaters and places of amusement be grouped on some one large artery near the center, with ample space for the crowd of spectators going and coming.

ELEMENTS OF THE CITY--ECONOMICAL

2nd-The economical element of the city involves two considerations-- (a) Distribution; (b) Finance.

(a) Distribution: this includes international and internal commerce and comprises:

Wholesale trade.

Retail trade.

Manufactures.

Dockage and Wharves.

The Railroad Depot.

The freight depots, docks and wharves group naturally on the water-front. They should be planned for indefinite expansion and connected with a complete system of warehouses-served on the one hand by railroad tracks or canals and on the other by broad roadways. The warehouse system should be so schemed as to distribute the raw material directly to the

manufacturing quarter, and other products as directly as possible to the wholesale trade districts. These in their turn must distribute easily to the retail quarter. The retail quarter follows, in general, in its growth, the residential districts which it serves, limited by the steeper grades of the contours. Thus the whole working city is governed in its location and growth by the two conditions of a maritime city--the water-front and the available level ground.

WATER-FRONT

San Francisco possesses about ten miles of water-front. As compared with other large cities this is very little, and there is no doubt that it will be inadequate to the needs of the future. Although there is nothing to check its expansion down the eastern bayshore to the county line and beyond, its value decreases as it becomes more remote from the center of the city. It is therefore thought necessary to develop as much as possible that part of the water-front extending from the ferries to Hunter's Point. A system of docks, inclosed by the sea wall, as shown on the plan, would triple or even quadruple the extent of wharfage. The increased quantities of cargo would be stored in a system of extensive warehouses, thus concentrating shipping as much as possible. It is not the aim here to solve the problem of property interests or to lay down in detail the scheme suggested, but merely to indicate the direction in which it should be studied. The question of circulation to and from the city has been considered and will explain itself.

The Outer Boulevard follows the sea wall. It is necessary to connect it with that section of the city lying near it, inhabited by people of moderate means. Where the main arteries from this section intersect it, there should be piers for public recreation, a yacht and boat harbor and vast bathing places, both inclosed and open-air. People will seek the Outer Boulevard, and will find refreshment and benefit from the water frontage. The design of the roadway arranges for this without interfering with its use for shipping.

SUBWAYS

Rapid underground transit solves the problem of moving large crowds from one center to another in a manner that no surface system can accomplish, and inasmuch as surface traction renders boulevards less agreeable and less serviceable for other traffic, it is suggested that the main diagonal arteries proposed on the plan should be provided with an underground service of cars traversing the center by means of a loop described under the central plaza (the necessary excavations made simultaneously with the construction of the new arteries). There should be another loop line under the artery described as perimeter of distribution. At least two lines should be constructed at right angles to one another as the growth of the population warrants; the most pressin- need at the present is that of Market street. The economy in time of covering the greater part of a journey across town, by rapid transit, completin- it by transfer with a surface car, is self evident. The problem in its simple form, on level ground or slight grades, has been dealt with successfully in other cities and needs no comment. Where, however, the steeper grades and contour roadways extending around the hills are encountered, it is suggested that the subway might be built as a gallery, below the roadway, opening to the view, or the car line built on the slope slightly below the roadway.

The wholesale quarter represents:

- (1.) Natural Products.
- (2.) Manufactures.

The former should be given precedence in accessibility to the retail dealers and markets for the daily distribution of perishable goods.

When necessary the retail quarter should be relieved from congestion by arcades and should have broad sidewalks.

(b) Finance. The finance center comprises: Banks, exchanges, insurance buildings and general office structures. It is most naturally situated between the wholesale and retail quarters, should be directly accessible to these from at least one great artery of the city and also from the administrative center.

The ideal would be, perhaps, a financial forum, which although surrounded and served by working roadways, should exclude vehicles from its center. In the form of a court or series of courts it should be fronted by the most important and frequented financial concerns; the Stock Exchange placed as the focal point on the main axis.

ELEMENTS OF THE CITY--RESIDENTIAL

3rd-Residential--(a) Urban, (b) Suburban, (c) Country.

(a) The residential districts develop as necessity demands; the pioneers or small householders retiring in many districts before the advance of better improvements. The most desirable district should be studied in anticipation for the right size of

block, size of street and general disposition, preservation of view points, park areas, etc., in order that once settled into place the best districts may be valuable to all and initial errors will not have to be rectified at great cost. A great charm might be lent to certain quarters, particularly the less expensive and flatter sections of the city, by the elimination of some of the streets in the monotonous system of blocks, and substitution of a chain of park-like squares, formed in a measure by the unused or misused back-yard areas.

The isolated square of the Old World, unless maintained by wealthy residents, is a quiet, almost desolate spot, seldom feeling the throb of life. The chain is suggested to obviate this, and induce a current of life to flow agreeably from end to end, to the exclusion of unnecessary vehicles, thus leaving the main traffic to the intermediate streets. In case the houses front on the squares a new system might be evolved. Thus the cars and service might be thrown on the streets (narrowed), whilst the Park chains would become public avenues of beautiful planting, in which one could walk with great comfort, and where children could play, free from danger of traffic. Such a system would provide well for children who seldom know any life except that upon the streets of the city and would be the natural approach or connecting link between the larger parks and the playgrounds.

BOROUGH CENTERS

As the city grows such places as Colma, Ocean View and Baden, which will eventually become borough centers, should reserve large commons, on which may face the civic buildings.

THEORY OF THE HILLS

Theoretically the hills are a series of planes diminishing in their ascent. Considering only the more important hills, this indicates the character which should be given to roads climbing them, for each hill or succession of hills should be circumscribed at its base, as already described, by a circuit road. As the higher levels are reached in unbuilt tracts the level circuits or contour roads become easy of accomplishment. They should be repeated at various heights and should be connected by easy inclines. Places of interest should be emphasized by terraces with appropriate approaches.

THE OUTER BOULEVARD

ALONG THE WATER-FRONT--NORTH

Taking the foot of Market as a starting point, the Outer Boulevard runs north along East street, traversing the docks and passing around the base of Telegraph Hill. The direction of this part follows the line of the water-front; where it passes close to the wharves it cannot take the same level as the street, but must be elevated. It is therefore proposed to carry it over the warehouses, its roadway forming their roofs. This will give the city an extensive line of fire-proof storage property and will enhance the value of neighboring realty. This elevated part of the boulevard may be beautifully treated. There should be enough space to allow a foot or two of earth for planting. It will then be an ideal place for a ride or a walk, the passer-by looking down on the shipping below, and when he tires of watching the activities and listening to the voices of the men engaged in the work of the port, he may note the changing aspects of the sea and study the effects of sunshine and shadow on islands and mountains seen through the masts of the ships. This treatment will lend delightful variety to a drive on the boulevard, and will add a special charm to the life of the city.

THE PRESIDIO

At the intersection of the boulevard with Montgomery avenue it is proposed to rebuild Fishermen's Wharf and to construct a yacht harbor, a recreation pier and a ferry slip. After skirting this quarter of boats and nets, of fishermen and markets, the boulevardrounds Fort Mason and emerges on a straightaway run along Lewis street to the Presidio, in full view of the northern reaches of the bay, always covered by sails and steam craft, with Mount Tamalpais in the background across the reaches of the water. Entering the Presidio reservation and sweeping around the parade ground, as shown on the plan, the boulevard climbs the slope to McDowell avenue. Looking east from this point the whole bay may be seen, and rounding Fort Point, the Golden Gate comes broadly into view. Here also the military terrace comes into view, forming another delightful incident of the journey.

POINT LOBOS

Here it sweeps down across Lobos creek, reaching the headlands. It will follow their contour to Point Lobos and thence down to a broad terrace and shelter opposite the Seal Rocks. On these headlands it may either parallel the new electric

road, though at a lower level, or rise along the crest of the cliff to a level of 300 feet and then gradually descend again until it reaches the terrace.

From the concourse in the Presidio to this terrace the view of the Golden Gate is uninterrupted, and stretches far away to the north, the west and the east.

ALONG THE OCEAN SHORE

Running south, the boulevard follows the Cliff House road until it reaches the Great Highway, and then, bordered on the east by the Park and on the west by the ocean, it carries in a straight line to the northwestern section of the Laguna de la Merced country.

The special treatment requisite for this ocean section of the boulevard will be based on the plans of Mr. McLaren. It is proposed that the boulevard be built at a certain elevation above the present highway, which should eventually be raised to the same level. The normal height of the sand-dunes, according to observations made, dictates the level of this roadway.

Entering the Merced country, the boulevard skirts the western shore of the lake, and crossing the county line, traverses a wide, sheltered valley to Colma. This will probably be a borough center.

From Colma to a point near Baden station (the 11-mile house), the boulevard corresponds with the San Mateo highway. Then it either runs between South San Francisco and the outer hills of San Bruno Mountain or crosses the beautiful valley situated between the main line of hills and the southern spur, reaching the bay at Sierra Point.

THE WATER-FRONT--SOUTH

At Sierra Point the boulevard turns northward once more, having now almost girdled the peninsula. Skirting Visitacion Bay at the water edge and crossing the hills, it joins Railroad avenue, crosses Islais creek and traverses Kentucky street to the water-front. Then, following East street to the foot of Market, which was the point of starting, the outer boulevard completes its circuit of about thirty miles.

THE SEA WALL

That portion of the boulevard which strikes inland from Sierra Point, across Railroad avenue and Kentucky street, will eventually be replaced by a driveway following the line of the Sea Wall. Thus far the Sea Wall has been planned only to the county line. That is merely an arbitrary stopping-place, and without doubt the increase in population and business of this important section of the city will necessitate the extension of the Sea Wall into San Mateo County, at least as far as Sierra Point, which it will reach in almost a direct line. When this comes to pass, the present plan for the southern part of the boulevard will be modified. Instead of pursuing the Railroad avenue and Kentucky street route to the water-front, it will be carried north from Sierra Point around Hunter's Point and so reach the foot of Market street.

CONTINUATION OF THE GREAT HIGHWAY

Where the boulevard enters the Lake Merced country, after traversing the complete length of the Great Highway, a new driveway, a continuation of the Highway, should begin. This should be built along the ocean side of the hills, and should extend south-ward as far as possible. In some places it should pass near the water, in others higher up, as is the case with those celebrated driveways of the Riviera which skirt the Mediterranean from Nice, through Ville Franche and Monte Carlo, to Mentone and beyond.

Both roads, that is to say, this ocean highway and the inner boulevard, should wind in and out, following easy contours and grades. This treatment will insure great charm; at some points the Pacific will be disclosed; at others the beautiful Laguna country, with its gem-like water and its boundaries of high hills. One has but to recall the high driveways beside the sea at Monterey and Bar Harbor to realize the superb natural scenery that such a road will easily open up to San Francisco.

NEW STREETS, BOULEVARDS AND PARKWAYS

[typical street section I6]

What San Francisco requires is the intelligent study and economic reform of its present street distribution rather than any immediate expansion. A scattered city entails unnecessary labor in teaming and in traffic generally. As it extends its outer boundaries it is apt to leave its center honey-combed with neglected, and therefore deleterious, quarters. So, while there must be expansion, it should be rather by carefully studied highways than by ill-considered tracts with no main artery.

The first step in civic improvement should be towards ideal streets, faultless in equipment and immaculately clean. Until this is taken, monuments and statues are out of place; men and events can be much more effectually commemorated by street improvements.

DIAGONAL ARTERIES

The rectangular plan of the streets of San Francisco has rendered inter-communication difficult, more especially where the grades are very steep, as is often the case. To overcome this difficulty of moving from center to center, diagonal streets should be cut in many places, and certain streets should be widened, extended and regraded.

It is not within the scope of this report to lay out the streets and public centers with exactitude, but rather to indicate their general size and locations, leaving the details to those public servants who, from time to time, will have charge of the actual execution of parts of the plan. Of course, nothing is here proposed that is not entirely feasible.

First in importance is the extension of the Panhandle to the center of the city.

The problem of rendering most accessible the large parks already in existence has been carefully studied and its solution has been found to be the extension of the Panhandle directly to Market street. Any other working-out of the problem presents greater difficulties and would give more roundaut, and consequently less dignified results.

PANHANDLE EXTENSION [image I7]

The Panhandle extension, involving a whole block in a direct line with the existing Panhandle, is bounded by Oak and Fell streets, whose grades, as working roadways, are to be left almost intact. But to obtain a good driving grade between these streets certain changes must be made; the grade raised in places between Gough and Laguna and Scott and Broderick streets, and a deep cut in the hill made between Laguna and Pierce streets.

The grade, rising gently from Van Ness avenue, with a maximum of 5 per cent, reaches its summit at Steiner street and thence sweeps gently down and up to join the existing Panhandle at Baker street. A certain sympathy is thus obtained between the drive and the natural contour of the land. Lined on either side by a double row of black acacias, the drive is relieved from monotony by a planting of shrubs and flowers, while masses of larger trees inclose the vista with an interesting skyline.

The blocks from Van Ness avenue to Octavia street, where the grade is practically level, will, no doubt, become a commercial district. Here the Panhandle is reduced to a boulevard 150 feet in width.

Beyond Octavia street, as the grade increases, the necessity for cross traffic and entrances diminishes, and the planting becomes gradually richer until the maximum of interest is reached at the highest grade by the addition of terraces, with hanging gardens of flowers. From the summit the drive dips almost imperceptibly and with increased picturesqueness of planting reaches the point of transition, a public *Place* with central motif. From this one emerges into the sylvan beauty of the original Phnhandle. This round point is also the junction for the auxiliary Panhandle from Market and Dolores streets and other boulevards to be described hereafter.

West of Octavia street, only Fillmore and Devisadero streets are carried through. There the necessity for cross traffic is imperative. It is suggested that Devisadero be carried under the drive and Fillmore over the drive. The objection to bridging the drive is met in a measure by the necessity or desirability of having a crowning feature on the hill. The viaduct can be made interesting architecturally and hung with flowers and vines, forming a rialto to the great driveway.

For purposes of approach and general harmony of effect a number of changes in the way of filling and cutting on the actual grades of Fell and Oak streets are recommended, as shown on the plan. These, however, are not necessary to the immediate execution of the Panhandle project.

THE CENTER OF THE CITY

The Panhandle is to meet Market street at Van Ness avenue, and the crossing of these three great thoroughfares naturally indicates the center of the city. Accordingly, this junction is to be a spacious concourse, from which wide thoroughfares will radiate in all directions.

At this junction there should be constructed a semi-circular *Place* having for its center the intersection of the axis of the Panhandle and Van Ness avenue.

PERIMETER OF DISTRIBUTION

The thoroughfares radiating in all directions from this *Place* will intersect at various points the circular boulevard described in the Theory of the Civic Center as the "perimeter of distribution." At each of these points will be constructed a public

Place of the form and size indicated on the plan.

This perimeter of distribution will consist of a number of arteries connecting the various *Places*. They run as follows: Starting from the western facade of the City Hall at Larkin and Fulton streets, up Fulton as far as Gough; thence by means of a diagonal to Octavia street at the Panhandle extension; thence down Octavia to Market;* from Market and Octavia streets, by means of a diagonal cut, to Fourteenth and Capp streets; thence down Fourteenth to Eleventh and Bryant streets; thence by means of a diagonal to Eighth and Harrison; and finally up Eighth street to City Hall Square.

*In regard to this section of the Perimeter, Its use would involve a slight reduction of grade. This could be made in conjunction with the proposed reduction of grade on Market Street at this point.

THOROUGHFARES RADIATING FROM THE GREAT CENTRAL PLACE

Through the great central Place will pass,

First: Market street, extending on the east to the ferries and on the west around Twin Peaks to the ocean.

Second: The Panhandle, extending to the Park and Beach.

Third: Van Ness avenue.

Fourth: An avenue in prolongation of the Panhandle south of Market street to the bay. It will afford a direct and easy access to and from that section, and should terminate at a square, fronting the Pacific Mail Dock, through which the outer boulevard passes. At Howard street it will cross Eighth, which is to be made the main artery to and from the Potrero and the dense business districts north of it. It will also cross the extension of Kentucky street from South to Townsend, which is a link of the Outer Boulevard system. This continuation of the Panhandle should be not less than one hundred feet wide between the buildings.

The extension across Market street of the Panhandle and Van Ness avenue connects the two portions of the city north and south of the main artery and will prove an indispensable factor in its growth. Along both their paths should be strewn peoples' parks and gymnasia.

Fifth: diagonal avenue, one hundred and fifty feet wide, in prolonga-

tion of Van Ness avenue from Market to Fourteenth street. Here a public *Place* should be made. Mission and Howard streets should be widened from this point south. Capp street, which is between them, should be completed and widened as a park or market-way. Fourteenth street should be widened from the last named public *Place* to the *Place* at Bryant and Eleventh streets. This widening should also be extended westward to the junction of Dolores and Market streets.

Sixth: A diagonal avenue running to the City Hall at Larkin and Fulton streets, where it will enter a proposed public *Place*

Seventh: Eleventh street, widened and extended as far as Bryant street. Here a large public space should be reserved, on which the Union Railway station may properly face. This widening of Eleventh street should be so done as to make its axis cross the point where the axis of the Panhandle and Van Ness avenue meet. This practically amounts to creating a new street.

Eighth: A diagonal avenue in prolongation of Eleventh street widened. This should be cut to the intersection of Gough and Fulton streets, where there should be a public *Place*. The diagonal should then extend in the form of a parkway to Golden Gate avenue, where it joins Jefferson square and forms with it a civic garden as elements of the perimeter of distribution.

Fulton street should be widened from Larkin to Gough street.

Octavia street should be widened from Oak to Market street.

Golden Gate avenue should be widened from Van Ness avenue to Laguna street.

A diagonal should be cut from Market and Octavia to Capp and Fourteenth streets.

A diagonal should be cut from Gough and Fulton streets to Octavia street at the Panhandle extension.

Fourteenth street should be widened from Capp to Eleventh street.

MARKET STREET

The increasing congestion of lower Market street indicates the necessity for widening this thoroughfare. It may be accomplished gradually, as done in the Old World, by establishing new frontage lines, all future improvements replacing old structure 's to conform to these lines. The completion of this widening will thus be measured in time by the economic life of the most substantial existing structures.

TREATMENT OF EIGHTH STREET

Eighth street should be widened from Market to the extension of the Panhandle. Where it crosses the latter there should be

a small public *Place*. From this *Place* Eighth street should be widened and made a continuous parkwayto Hooper street. It commands for its whole length a view of the City Hall dome. It may then be used as a playground for the neighborhood on both sides. At Hooper street there will be a round point, inclosed on the east by a public athletic ground.

From this round point a parkway one block wide should extend south to Nineteenth street, which will be the northern boundary of the proposed park on Potrero Heights.

From this round point also Sixteenth street should be widened and extended to the Outer Boulevard. Potrero avenue should extend from Division street north to its intersection with Eighth street and south to Twenty-sixth street.

From the intersection of Eighth and Harrison streets a wide diagonal avenue should be made, passing through the public *Place* in front of the proposed Union Depot and continuing on to Twenty-second street, as shown.

DIAGONAL FROM MARKET STREET TO THE MISSION

A wide diagonal should extend from the foot of Market street to the intersection of Harrison and Sixth streets. This roadway would then carry the heavy drayage from the northern shipping and wholesale district to the Mission and beyond, and would thus relieve the growing congestion on Market street. Harrison street from Sixth to Eighth should be widened.

In order, further, to facilitate communication between the North and South of Market street, it is proposed to extend across this artery Grant avenue, Mason and Leavenworth streets, as shown.

A diagonal should extend from the Ferry to the intersection of Sansome and Pacific streets. Pacific street should be widened to the width of Pacific avenue.

Sansome street should extend across Market street, as shown, to Howard street. It should be widened from Market street to Filbert, where a diagonal should continue it to East street north.

Montgomery avenue should be widened and extended from Washington street to Market, passing around a monumental bourse, bank or office building which should occupy the center of the block bounded by Sansome, Sacramento, Battery and California streets. Montgomery avenue should extend south of Market street, in the line of Fremont, to meet the diagonal proposed for that neighborhood.

At the foot of Montgomery avenue, where it meets the Outer Boulevard, there should be a yacht harbor and a recreation pier, as shown. (These are mentioned in connection with the Outer Boulevard.)

From Montgomery avenue and Broadway a diagonal, almost level, should run to Bay street at Hyde, thence west on Bay street to Larkin, thence to the crossing of Lombard street and Van Ness avenue, where it will meet the diagonal described below, which runs to Broadway.

APPROACH TO THE CALIFORNIA-STREET HILL

A diagonal from the corner of Golden Gate and Van Ness avenues should run to the intersection of Geary and Leavenworth streets, and from that point to Bush street on easy grades. From Bush and Powell streets it should run on a curve to Sacramento and Powell streets, crossing California street at an elevation by means of a bridge. (The treatment of this bridge should be architectural, in order that it may form a crowning feature of the view from lower California street.)

Running to the intersection of Taylor and Washington streets, the roadway should lead by way of Taylor street south to the Heights of California Hill. Its continuation from Taylor and Washington streets connects with Pacific street at Jones, from which the northern heights of Russian Hill are served, and encircling the hill to the northeast, reaches the junction of Van Ness avenue and Lombard street, already mentioned.

There should be a winding road starting from the corner of Broadway and Fillmore streets and passing through the southeastern part of the Presidio to the Main Entrance, as shown.

Point Lobos avenue, from the corner of Hamilton square to Sutro Heights, should be a boulevard.

A diagonal should run from Geary and Leavenworth streets to Broadway at Octavia, intersecting Van Ness avenue at Sacramento.

CHANGES OF GRADE

A change of grade is recommended for Golden Gate avenue from Hyde street to Taylor. Likewise for Leavenworth street from Turk to McAllister street, and for Jones street from Turk to McAllister.

CONNECTION OF DEVISADERO STREET WITH CORBETT AVENUE

It is proposed to connect Devisadero street, which is one of the important cross-town thoroughfares, with Corbett avenue by means of a diagonal running from Haight street to Duboce avenue and Castro street, and thence around the hill in the form of a crescent. This diagonal will connect the north shore with the Lake Merced district by passing around Twin Peaks.

From the round point of the Panhandle at Baker St. six roads branch out.

THOROUGHFARES RADIATING FROM THE PANHANDLE AT BAKER STREET

lst. This road should sweep southwest on a rising grade to meet Ashbury street at Frederick street, and continue thence to the narrow terrace located at the southwest corner of the Amphitheater.

2nd. A diagonal to a round point located at the southeast angle of Golden Gate Park, from which one road leads southeast to the north entrance of the Amphitheater and continues up to the terrace, mentioned above, by way of Clayton street. It runs to the Great Highway, traversing the whole Sunset district.

3rd. The diagonal between the Baker street round point and the junction of Market and Dolores streets, which has already been mentioned. This is of great importance. It will afford an outlet to the Park and Presidio for the whole Mission district, and has long been contemplated and demanded by the residents in that section of the city.

4th. A diagonal to the corner of Hayes and Baker streets. This is to continue up Baker to Turk street, thence in a crescent through Calvary cemetery to a round point at Presidio and Point Lobos avenues. From this round point it will sweep, practically on a level grade, to Alta plaza, thence down Jackson street, over two blocks to Broadway, along Broadway to Octavia street, and thence by a diagonal to the corner of Lombard street and Van Ness avenue.

Everything possible should be done to widen Lombard street and make it a boulevard from Van Ness avenue to the Presidio

5th. The diagonal to the Presidio. It traverses two cemeteries and brings up at the First avenue entrance of the military reservation. This is a most important road, as it is a continuation to the Presidio of the diagonal running south from the Panhandle to the Mission district.

6th. A diagonal to the northeast corner of Golden Gate Park, and thence to the intersection of Point Lobos avenue and the new parkway that connects Golden Gate Park with the Presidio.

The streets bordering Golden Gate Park on the north and south should both be widened to boulevards.

From the southwest corner of Jefferson square a diagonal leads to the southeast corner of Hamilton square, thence to the corner of Presidio and Point Lobos avenues, running on Geary street widened.

The parkway between Thirteenth and Fourteenth avenues is already definitely planned. From its center other avenues radiate, as shown. All are necessary in order to afford reasonably direct routes of communication and to concentrate traffic at certain points.

DIAGONAL ARTERIES IN THE SUNSET DISTRICT

West of Twin Peaks lies the Sunset District. In its center there should be a public square from which four avenues radiate:

lst. To Seventh avenue, joining the diagonal from the Panhandle at Baker street, by way of H street widened.

2nd. To the southwest corner of Golden Gate Park.

3rd. To the northwest corner of the Lake Merced property.

4th. To the public square now owned by the city and bounded by Twenty-sixth, Twenty-eighth, V and W streets.

PARKWAY THROUGH SUNSET DISTRICT

East of the above mentioned square there should be another public square fronting the ocean, as shown. These two squares should be connected by a parkway. This treatment promises unusual beauty and will greatly enhance the pleasure of living in that vicinity.

This parkway should be carried east to intersect with the, parkland about Twin Peaks. An entrance at Nineteenth avenue will preserve the view of the whole sweep of the ocean north and south, which would otherwise be lost by the gradual building up of this district.

From the outer end of this parkway two diagonals should run, one northeast, the other southeast, as shown. Where they cross other diagonals there should be round points.

Nineteenth avenue should be widened from Golden Gate Park to the northern boundary of the Lake Merced district.

PARKWAY BETWEEN TWENTY-THIRD AND ALVARADO STREETS

A cross-boulevard or parkway should be made between Twenty-third and Alvarado streets. This parkway should extend from Bellevue street to the proposed park on Potrero Heights and thence to the Outer Boulevard at Kentucky street. This would necessitate the cutting through of certain blocks of Alvarado street now non-existent. The choice of this space for a parkway is governed by an interesting consideration, viz: its axis corresponds with the axis of Twin Peaks, and it would

therefore yield the most beautiful view of them. But the parkway has other advantages. It would afford direct communication between the park on Potrero Heights and the superb park spaces at the west end, and at the same time it would furnish wide breathing spaces and playgrounds for the numerous residents along its entire length.

Probably no other expenditure of money will bring surer returns in health, happiness and consequent good citizenship than the sum required to construct this parkway.

PRINCIPAL ARTERIES OF THE MISSION

This parkway will intersect a large public square into which all the principal streets of this part of the city will open. These streets are six in number, as follows:

lst. The three-fold thoroughfare, formed by Mission, Capp and Howard streets, which will extend from this square north to Van Ness avenue prolonged and which has been described already. It is intended to exclude wheel traffic from Capp street, to arcade it on both sides, and to face upon it fine shops that will extend through to Mission street on one side and to Howard on the other. It will also be widened and planted as a parkway and will become a market-place continuing throughout the Mission.

2nd. The diagonal from the Railway *Place* described above.

3rd. A wide diagonal from Dolores and Eighteenth streets to this square.

4th. A diagonal running from this square to the intersection of Potrero avenue and Twenty-sixth street, and thence to a round point at the intersection of the County Road and Eve street. From this round point a parkway and a boulevard should start. The parkway, similar to the cross parkway described above, would run between Ninth and Tenth avenues and would penetrate to Railroad avenue. The boulevard would run to the intersection of Charter Oak avenue and Islais creek channel, Charter Oak avenue being extended south to the intersection of Railroad avenue and Wilde street.

MISSION BOULEVARD

5th. A great artery, which might well be called Mission Boulevard, running southwest from this square to San Mateo County. This should be two hundred and ten feet wide and should continue to Islais creek. At its intersection with the latter a large *Place* should be built, from which many roads will diverge.

In developing a Theory of the City mention was made of the fact that San Francisco, on account of its peninsular situation, has but one outlet by land-its southern one. Eventually there will be three highways connecting San Francisco by this route with San Mateo County.

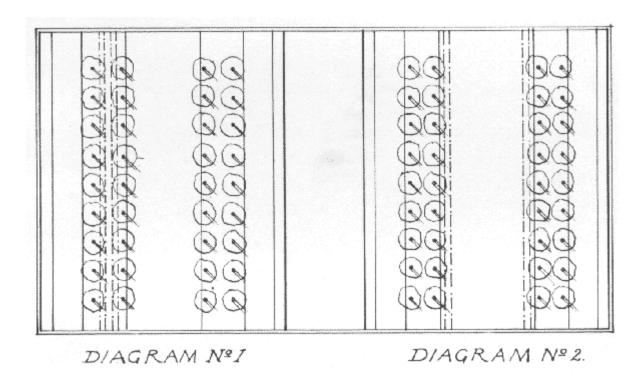
One will drain the eastern section. (By way of Railroad avenue and Charter Oak avenue completed and extended from Potrero avenue and Twenty-sixth street to the round point at Wilde and Fortieth avenue south.)

Another will tap the western section by way of the Lake Merced country.

The third and most important will run from the heart of the city through the Mission. This is the Mission Boulevard, into which the first two will flow south of San Bruno Mountain.

Four highways have already been referred to as opening into the large public square to be established on the main axis of Twin Peaks where Mission, Howard, Twenty-third and Alvarado streets intersect. Into this, as has been indicated, will flow the new routes to the ferries, to Golden Gate Park and the Presidio, to Hunter's Point and South San Francisco and Mission and Howard streets.

At this square a fifth highway, Mission Boulevard, also begins. Two hundred and ten feet in width it sweeps, at a grade of from one and one half to two and one third per cent, to the saddle in the hills between Bernal Heights and the Fairmount Tract, where a cut of 35 feet is made. This is the City Gateway, the natural entrance to the city. From this point the road drops gently at a grade of two and one fifth per cent to Islais creek, where a fill of 15 feet is proposed, and rises at one per cent grade to a level stretch at an altitude of 160 feet and then continues to rise at a grade of two and one third per cent to the county line. At its intersection with Foote street an alternative route is suggested, departing from the Mission roadbed and running to the intersection of the Southern Pacific railroad with Worcester avenue, thus economizing in ascent and descent nearly 100 feet.



This boulevard should consist, as shown in the accompanying diagram, of five divisions. Three of these are roadways, comprising the principal roadway in the center and two smaller ones on the outsides. The central roadway is separated from the smaller one on either side by a planted, space. These, therefore, are the five divisions of the boulevard, and their order, reading on the diagram from left to right, is: smaller roadway, planted space, central roadway, planted space, and smaller roadway. Both planted spaces will include gravel walks, and, in addition, there will be in one, a double track service for cars, and in the other a bridle-path. These latter sections will be contiguous to the main roadway, as shown on diagram No. 1, or the boulevard may be arranged as shown on diagram No. 2, in which the cars are placed on either side of the central roadway-making one planted space a bridle-path and the other a promenade.

ISLAIS CREEK PLACE

At the crossing of Islais creek it is proposed to create a public *Place* into which will lead other arteries, viz:

Silver avenue (deflected).

Ocean avenue (extended).

Crescent avenue (extended).

Rock Cañon roadway (proposed).

Visitacion Bay roadway (proposed).

To obviate the disadvantage of cutting across Islais creek it is proposed that an upper and a lower parkway be made by filling in the creek to the west of the *Place* and there creating a small lake. From this the water will flow in cascades to another small lake east of the *Place*, and thus there will be an upper and a lower waterway, as at the Bois de Boulogne in Paris. On the *Place* a terrace, overlooking the lower parkway which winds to the bay on the east, will afford an interesting view.

From the round point at Islais creek three roads are shown, east of Mission Boulevard, diverging to the south and through the valleys in the hills to the Outer Boulevard. These all lead through beautiful scenery and are desirable both from practical and esthetic standpoints.

6th. The extension due south from the square of Mission, Capp and Howard streets to Bernal Heights, as shown. These roads already exist.

It has been suggested that the present right-of-way of the Southern Pacific Company in this territory may some day be traversed by an electric road. It has been suggested that when this comes about the right-of-way should be widened and that a traffic road for teaming should be added. This is practicable, but would necessitate considerable grading where the tracks are now carried on trestles.

West of Mission Boulevard two other roads are shown. One passes through Glen Park, ascends Rock Cafion to join the Corbett road, runs across the valley of the San Miguel to Laguna Honda and there joins Seventh avenue, which is widened

as far as H street.

The other crosses Islais creek. It is the extension of Ocean avenue, which runs through the Merced Lake Valley to the Great Ocean Highway.

University street should be widened as shown and its extension carried across Islais creek on a viaduct to meet Holly street widened, thus forming an outlet to the city by way of the Mission Boulevard.

From the round point at the junction of Berkshire and Arlington streets (Fairmount Tract) a road should rise on a gentle grade on Arlington street to Mateo street, cross thence to the intersection of Miguel and Palmer streets, and, using Palmer as far as Harper street, should rise to the terrace or outlook above, as shown.

TRAFFIC TUNNEL THROUGH ASHBURY HEIGHTS

In addition to the graded roads crossing Ashbury Heights, which connect the Mission with the northwestern portion of the city, it is advisable that there be a tunnel for car traffic. This as shown on the plan, should enter the hill at Clara avenue north of Seventeenth street and emerge at Parnassus avenue and Clayton street.

This tunnel would greatly facilitate communication between the Sunset district and the city proper. It should be placed on as direct a line as possible between them and should enter the hill at a low level, so that there may be a clear distinction between it and the roads over the hill. By placing it at the lowest possible level the advantage of directness would be gained and the site of the proposed Amphitheater would not be interfered with.

The diagonals shown on the plans which connect the Outer Boulevard with parallel boulevards running through the Potrero and South San Francisco need no special explanation.

In general it may be set down that the proposed roads, when taken in connection with those already existing, will open the city on all sides through arteries crossing it from side to side in the most direct manner. While the scheme aims at an ideal arrangement of thoroughfares, it is careful also to take into account the many steep grades and other conditions that can never be entirely overcome. It must be carried out little by little, as the needs of the city demand and as the growth of the commonwealth furnishes the means of accomplishment.

HILLSIDE STREETS

As a rule the streets that run into the hills should end where grades become too steep for easy carriage roads. In the unbuilt, outlying districts, where street systems already exist the proposed treatment will vary according to particular conditions. Where the grades are reasonable the present street system will remain: where the grades are so steep as to make the streets inaccessible the system will be obliterated and replaced by contour roads, which should be so placed as to form junctions with available streets already existing. In certain cases these contour roads would become continuous. This would be effected by repeating them at several levels and connecting them by means of easy-graded inclined planes.

On the southeastern slope of the hill, below Buena Vista Park, a study of the existing streets has been made with a view to illustrating the advantages of continuous streets encircling a hill. Thi 's has been done by the suppression of some streets and addition of others contributing to this end on easier grades.

PUBLIC SQUARES AND ROUND POINTS

THEIR GENERAL TREATMENT

The various forms lent to the public concourses by conditions of existing and proposed streets, of grades, etc., render a typical description impossible. They will vary from actual park spaces to simple work-ways for vehicles. However, their general treatment, as to dimensions, paving, crossings and planting, is shown on the map.

Where public buildings are concerned uniformity of cornice height and regularity of design should be observed and when great private buildings surround these concourses they should have a height limit. (See general recommendations.)

A special study should be made of each concourse, so that the best results may be obtained by making the designs of private structures contribute to the general effect. In many cases the vistas of streets converging on these squares might be closed by appropriate architectural motives. This applies particularly to those concourses through which the main arteries of the city flow.

CIVIC CENTER [map I4, aerial view I5]

Of these concourses the most important architecturally are the Civic Center and its public *Places*.

mhtml:file://C:\Cliff%20House\reference\Daniel%20Burnham\burnham.mht

The architecture of the Civic Center must be vigorous if it is to hold its own and dominate the exaggerated skyline of its surroundings. The climate of San Francisco admits of a bold style of architecture, for the atmosphere softens profiles and silhouettes. The column should be freely used as the governing motif.

CITY HALL SQUARE

It is proposed to enlarge City Hall Square in the form of a semi-circle. In order to accomplish this from 20 to 25 feet of the property surrounding the Square and about the same amount along City Hall avenue and along McAllister street from Larkin toLeavenworth street should be purchased. On this space there should be constructed an arcade or colonnade of regular cornice height termnated by pavilions flanking City Hall Square at Market street. This treatment would, in some measure, extend the architectural effect of the Civic Center around the City Hall and impose a sense of order in its vicinity.

On gore lots facing public squares, where practicable, a treatment might be adopted similar to the well known Fontaine St. Michel of Paris. This suggestion applies to such a corner as the gore of Market and Geary streets, where more open space is required to relieve traffic congestion.

THE SMALL PARKS AND PLAYGROUNDS

[map of a playground I8]

The important part which adequate park spaces may be made to play in civic life is now generally recognized and need not be dwelt on here.

The small parks and playgrounds should be distributed uniformly throughout the city, the exact sites being chosen with a view to emphasizing their importance.

THEIR TREATMENT

The treatment of the small parks should be in accordance with one general ideal, some variety, of course, being allowed in the arrangement of details. They should present an agreeable appearance to passersby and plenty of shade and pleasantsurroundings to those who resort to them.

The playgrounds will admit of more individual treatment. Their distribution will be governed by the density of the population in various sections of the city. They should provide uniformly for the wants of all the people, men, women and children. The proposed parkways south of Market street will be auxiliary to them and will provide ample playgrounds for the very little children.

THE DISTRICT PLAYGROUNDS OF CHICAGO

This subject of district playgrounds has been very fully treated by Henry G. Foreman, President of the South Park Commissioners of Chicago, in an article entitled "Chicago's New Park Service," contributed to the Century Magazine. We cannot better illustrate the scope these playgrounds should have than by quoting extensively from his article. What he says of Chicago applies with nearly equal force to San Francisco:

"The Commissioners," he says, "had started out to provide simple parks; but the conditions showed that such places, to be serviceable in a city where seventy per cent of the people live in contracted quarters, must be more than breathing-spaces with grass, flowers, trees, and perhaps a pond and a fountain. They must afford gymnasia, libraries, baths, refectories, clubrooms, and halls for meetings and theatricals. They must be useful day and evening, summer and winter. The public must receive a continuous and ample return upon its investment-daily dividends in happiness, health and progress.

"Thus the idea of the field-house, or neighborhood-center building, had its birth.

"Every field-house contains a gymnasium for women and girls, provided with apparatus, shower-bath, plunge-bath, and lockers. In another part of the building is a like gymnasium for men and boys.

"Clubrooms, where meetings of athletic clubs, sewing guilds, and other organizations are held, and an assembly hall, are also found under the roof of each field-house. These halls are used for district meetings assembled for any good purposes, except political or sectarian. It is expected that these public meetings will replace the old neighborhood stagnation with neighborhood patriotism and unity of purpose and development.

"But the field-house does not afford all the service in the new parks. Outside of it is a large swimming-pool, provided with dressing rooms for men and women.

"In addition to the swimming-pool, each park has a shallow wading-pool for children and a sand-pit where they may

play. Each also has swings, giant strides, and other athletic apparatus.

"In the parks are running tracks, and all have outdoor gymnasia, connected with the indoor gymnasia, for supplemental service in summer.

"The park building is placed near the promenade and the concert grove, the outdoor gymnasia for both men and women, and the natatorium.

"The large feature is the assembly hall, shared by men, women, and children as a shelter, and arranged for lectures and entertainments. The ceiling is high, showing open timbers. A stage is provided, and, in close communication, a refectory, a retiring-room for women, and a smoking-room for men.

"Flanking this hall are the wings accommodating the social and athletic functions for men and women respectively. From the wings the hall is separated by entrance vestibules, controlled by attendants' offices and opening into the locker-room; the public toilets, and the staircases leading to a second story. Here are arranged the club-rooms, library, and class-rooms.

"The out-of-door swimming-pool is screened by the main building and by vine-covered pergolas, is arranged with a southern exposure, and is inclosed by walls on the north, thus gathering and reflecting the sun's rays. This raises the temperature and prolongs the bathing season. Flowering shrubs, vines, and lawns enrich the pool enclosure, and stretches of sand invite the swimmers to enjoy sun-baths.

"The dressing booths, in extended rows, are removed from the main building and are controlled by a special office. From the booths the swimmer passes to the pool through a shower bath, where there are soap and brushes. Adjoining the booths is the laundry, with the heating service. There also is a hair-drying room for women."

The intention is to include in each hilltop park a playground, arranged, if necessary, in terraces from which a good view of the city may be had. By thus affording the young appropriate places for recreation and giving them at the same time a broader outlook a twofold educational purpose will be served.

In general, the playgrounds should connect with some one boulevard or parkway, in order that they may be in touch with one another. In many cases the sites of these proposed parks are being placed at the junction of two or more of these large arteries.

It is important that an individual character be given to each park. This might be furthered by the use of a dominant family or variety in the scheme of planting. They might even be named from the flower or tree that predominates in them. Such a plan would have the effect of stimulating the interest of residents in the park located in their neighborhood.

The accompanying drawing shows a typical arrangement for small playgrounds. It is suggested as the plan for the proposed park north of Washington square. Advantage is taken of the sloping ground to give the additional charm of a terraced treatment--the small children being placed at a higher level than the ball field.

GENERAL TREATMENT OF THE HILLS

The many hills within the city limits may be grouped under the following heads:

- 1. Telegraph Hill.
- 2. Russian Hill.
- 3. Pacific Heights.
- 4. Lone Mountain.
- 5. Buena Vista Park.
- 6. The Twin Peaks group, including those that lie to the north, south and west of them and run together at their bases.
- 7. Bernal Heights.
- 8. Potrero Hill.
- 9. The hills south of Islais creek.
- 10. The ocean range west of the Lake Merced country; and
- 11. Sutro Heights.

Besides these there are numerous elevations, many of them densely populated and all more or less fully built up. For these no special treatment is now proposed.

It may be stated in general that the tops of all high hills should be preserved in a state of nature, while their slopes below

should be clothed with trees, not presenting a horizontal line where they leave off above, but a line adapted to the varying conditions of each case. (This does not refer to the line surrounding the hill horizontally at its base.)

The hilly districts call for special study. A system of contour roads at various levels connected by inclined planes should be adopted. Park spaces should be interwoven with the houses in places too steep for building, belvederes built and the summits crowned with foliage in the form of gardens or parks. The municipal authorities should allow no subdivisions of the hillsides out of harmony with this recommendation.

Where terraces are proposed they should be built in such a way as to modify the hillswhose outlines are too ragged or violent.

CONTOUR ROADWAYS

In the general treatment proposed a line of base has been chosen varying in height with each hill, but in the main horizontal, repeated at various levels on the higher hills. This takes the form of a level contour roadway accented at places of interest by terraces with approaches as shown on the plan. The advantage of this basic line both practically and esthetically is very great. It should be continuous and approached, as before described, by inclined roadways.

It is proposed in general to acquire for public purpose those slopes of the hills too steep for building; and where contour roads run through resident districts to reserve from 50 to 100 feet in addition on the lower side, in order to retain in some degree the outlook over the city.

The hilltops south of Golden Gate Park should be preserved intact as far as possible.

It has been suggested that the actual roadway of those streets too steep for driving be narrowed by the reservation of planting spaces. This treatment would redeem in a measure the furrowed effect of the city skyline.

It will be well to crown the summits of the hilly streets with one or two markers relieved against the sky or with a central suspended lamp.

All streets ending abruptly at a hill should be planted out, making an entrance to the park above. The latter would be attained by winding pathways passing through successive terraces and carrying the eye to the summit.

TELEGRAPH HILL

[view I9]

This hill is of historic importance and could only be removed at a great cost. It is recommended to leave it intact as to mass, to reform the street system gradually by terracing and planting streets impassable to traffic and, in general, to make the hill more habitable. The principal approaches are as shown on the plan; they lead to a contour road enclosing a park proposed for the summit as described under Parks.

RUSSIAN HILL

The roadway encircling Russian Hill has been described already. It is important that the streets abutting on this drive above and below should be terraced and planted in order that the drive may become as much as possible a parkway. The outlooks at street intersections will have a great charm. A terrace might terminate the vista of Lombard street from the Presidio.

PACIFIC HEIGHTS

The general recommendations made for steep streets on Russian Hill apply to the north slope of Pacific Heights. They apply in particular to the proposed approach from Van Ness avenue and Lombard street and its continuation at about 200 feet contour level from Broadway and Fillmore streets. By means of this terraced roadway passing through the Presidio, access is had on easy grades to the Richmond district at the First avenue entrance, and to the upper roads of the Presidio.

LONE MOUNTAIN

This should be left intact, the base only planted. The base line formed by the planting of Calvary cemetery as seen from the west, should be preserved and extended on the avenues surrounding the base of the hill.

BUENA VISTA PARK HILL

This hill, already richly planted with cypress trees and live oaks, forms the northern horn of the crescent of hills encircling the city. It should be provided with one or more terraces or outlooks commanding the splendid views in every direction and connected by planted avenues (as shown) with the Twin Peaks group.

THE TWIN PEAKS GROUP

[The steps to Twin Peaks (diagram) I10, The steps to Twin Peaks (view) I11, View from Twin Peaks I12]

The four approaches to this group from the city are already mentioned under "Streets, Boulevards and Parkways." They are, first-the extension of Market street, which will be the northeastern approach; second-Mission parkway, between Twenty-third and Alvarado streets, the approach from the cast; third-the contour grade from Islais Park and Mission street, the south-eastern approach; and fourth-the Panhandle and Ashbury street, which constitute the northern approach from the Western Addition.

The first is the most important. It is to extend by grades around Twin Peaks and will sweep down into the Lake Merced valley. This is the main drive and will be joined at various levels by the other three.

The approaches by Market street and the Mission parkway will command the most direct and imposing views of Twin Peaks and should be marked by terraces leading the eye to the summit. The southeastern and northern approaches are to be interrupted by terraces, which will be points of interest commanding a view of the peaks and of the city.

LEVEL CONTOUR DRIVE

Encircling the entire line of the hills there is to be a level contour drive, 600 feet above sea level, and where feasible on the high crests, one at 800 feet. These level contour roads will be connected with the various approaches and with one another by easy grades and will be so arranged as to leave the peaks unscarred bycuts across the eastern side. They exemplify the treatment of the hills already described in the Introduction and will afford most interesting views of the city, the bay and the ocean.

BERNAL HEIGHTS

It is proposed to encircle this hill by a level contour roadway at an elevation of about 200 feet, approached, as shown on the plan, from the north, the west, the east, and the south.

On the north, by those streets already existing, running through the heart of the Mission and united at the base of the hill in a square bounded by Twenty-sixth, Army, Mission and Howard streets. A winding roadway climbs the hill from the square, passing through successive terraces.

On the west, from the hills southeast of Twin Peaks, by a road crossing Mission Boulevard on a bridge.

On the east, from the Potrero, by a winding roadway starting from Potrero and Army streets.

On the south by a roadway rising from the terminal of a viaduct across Islais creek.

The treatment of the base and the streets abutting on it will be similar to that already described for the other hills.

POTRERO HEIGHTS

This hill it is proposed to encircle by a level contour roadway at an elevation of about 150 feet. This will be approached as described under "New Streets, Boulevards and Parkways," by gradients and terraces from the north, east and west. On the south it will be connected by an avenue with Bernal Heights. Thus it will complete the chain of horizontal circuit roadways at various levels which is to girdle the entire range of hills surrounding the city proper and form a base to each hill.

THE HILLS SOUTH OF ISLAIS CREEK

Lying between Islais creek and Visitacion valley and extending west to the Lake Merced district is a low range of hills. They are comparatively unbuilt upon. It is therefore suggested that their street system be modified where the grades are too steep for traffic, the steeper slopes being planted and a general system of terraces adopted which would embody all the suggestions made for the hills in other parts of the city and control future expansion across the county line to the south.

TREATMENT OF UNIVERSITY MOUND AND EXCELSIOR HOMESTEADS HILL

mhtml:file://C:\Cliff%20House\reference\Daniel%20Burnham\burnham.mht

The University Mound and Excelsior Homesteads Hill will exemplify this treatment. The eastern half of this hill is reserved for park purposes; the western half will be handled as follows:

It is to have a lower and an upper circuit road. The lower circuit road, which is at the base of the hill and at an elevation of about 220 feet, consists in part of existing streets and in part of diaogonal cuts connecting them. The upper circuit road, at an elevation of about 400 feet, is entirely new and follows the contours. Within the boundary of the latter read the street system is obliterated and gives place to a formal terrace and park treatment, which will make the summit of the hill a delightful place to live. Between the lower and the upper circuit roads the street system is modified in the general form of the theory.

To the east and west of this hill the street system is left in a great measure intact; on the northern slope it is replaced by a series of contour roads connecting the east and west. These run from Japan avenue to Felton street.

The upper and lower circuit roads should start and end in the park and should be treated as parkways, thus preserving and accentuating the unity of the hill.

THE OCEAN RANGE WEST

This range of hills should be left intact. More trees should be planted as a protection to the country on the east and to the Outer Boulevard.

SUTRO HEIGHTS AND CLIFF HOUSE

These are dealt with under "Parks."

THE LARGE PARKS NOW EXISTING

The Park Board estimates the present park area at from 1300 to 1400 acres, including some ground still unimproved. With the present population of 400,000 this gives an average of 285.7 people for each acre of park. According to estimates made by Henry G. Foreman of Chicago, the average for the most important cities of the United States is 206.6 persons for each park acre. So San Francisco is considerably below the average.

It is evident that with an increasing population more park area must be provided to meet future needs and bring the ratio nearer the proper average. The standard for large cities in the United States is set by Boston, where the average is 42.2 persons per acre.

The present park spaces of large area are grouped to the west of the city, and the poorer classes of the Mission and Potrero, who are already distant from them, will be still further removed as these districts expand toward the south.

Golden Gate Park presents a serious problem for the future--that of cross circulation from the Sunset to the Richmond district. Straight cuts north and south should be avoided. Instead diagonals, in straight or curved lines, should be carried across the Park as far apart as economy of time in crossing will permit. The diagonal boulevards traversing the districts north and south of the Park are designed to concentrate the traffic at certain points of intersection with the park boundaries. It is from these points that the Park cross roads should start. At each point of intersection there should be a small *Place*.

PARKS RECOMMENDED AND THEIR TREATMENT

Encircling the city are a number of tracts of land admirably situated for park purposes. Several of these are already public parks and have been mentioned in the foregoing chapter. In order to keep pace with the growth of population, it is proposed to convert the others into parks, thus completing the chain about the entire city.

SELECTION OF PARK SPACES

In considering what tracts might most wisely be added to the park system those places have been chosen which have a certain natural beauty, but are, nevertheless, ill adapted for private occupancy, either from their steepness, inaccessibility or difficulties of drainage.

For the most part selection has been made of those hills whose use as parks will shelter the city from the west by

enclosing it with a girdle of planting. This will start at Buena Vista Park, extend across the Twin Peaks group and its continuation to the south, over Bernal Heights and end at Potrero Heights. In case of a great conflagration this system of parks and connecting parkways would form an effective barrier ta its spread.

GENERAL TREATMENT OF PARKS

It is essential in a city of such elevations that the parks be studied for their effect from afar, as each hill affords a view of the others. It is for this reason that the terraced effect and the horizontal contour road is recommended.

It is suggested that a consistent type of architecture of the greatest simplicity be used in the large parks. Buildings, the memorials of fêtes or expositions, no matter how interesting they may be, have no real sympathy with a park and are therefore an unrestful influence.

If statuary is placed in the parks it is better to make formal parternes and all6es for its reception than to scatter it haphazard.

Although the romantic treatment of parks is admirable, it should at least be accompanied, in a certain proportion, by a more formal disposition of tree-planting, which will lend the added charm of contrast and color. In the smaller parks this amounts to a lesson of order and system, and its influence on the masses cannot be overestimated.

The striking beauty of the vista in celebrated European gardens, and in particular in the masterpieces of Le Notre, in France, is a sufficient argument for its application where conditions are favorable to its use.

The entrances to parks need not be covered portals.

The principal parks proposed are:

TELEGRAPH HILL

[view I9]

This hill has the great advantage of overlooking the docks and shipping. Advantage has been taken of this feature in many cities of the Old World, notably in Genoa and Budapest. It also commands a view of the entire bay.

Its summit would be an admirable location for a monument symbolical of some phase of the city's life.

It is proposed to enlarge the present park at the summit. It will consist of two terraces; one at a level of about 275 feet, the other, of about 250 feet. At this latter elevation a narrow driveway should encircle the hill.

ITS APPROACHES

There are two approaches to these terraces, both starting from Washington Square. They meet on the lower terrace at a point bounded by Kearny, Montgomery, Filbert and Union streets.

The first is a driveway beginning at the northeast corner of Stockton and Filbert streets. It sweeps around the hill to the north, developing in its ascent a view, from a terrace facing Chestnut street between Dupont and Kearny, of the Golden Gate and the northern bay.

The second is a terraced approach on the cast and west axis of Washington square, between Filbert and Union streets. This is a parkway and connects the park at the summit of Telegraph Hill with Washington square.

The contemplated playground north of Washington square completes the group.

Other approaches, terraced and planted as shown on the plan, in particular Kearny and Montgomery streets, will afford interesting vistas up to the summit of the hill.

The precipitous slope to the east should be provided with winding paths reaching and passing through many minor terraces in their ascent. A level contour path should be made on this side about the 100-foot line as shown.

FORT MASON

The city should acquire, for a bay shore park adjacent to the Outer Boulevard, the land bounded by Lewis and Laguna streets and Fort Mason; also that strip of land encircling the Government Reservation to the east and enclosing the proposed yacht harbor. By so doing it would be enabled to preserve the beauty of the point and to restrain the encroachment of any buildings other than club-houses and those of a semi-public character.

PRESIDIO

In view of the growing importance of the Presidio (it is now under the command of a brigadier-general), and of its

natural topographical advantages, everything possible should be done, with government cooperation, to make of it a monument to the United States Army. Already in a measure a public park, the Presidio may be made more accessible by cooperation with the military authorities.

Its treatment presents a double aim: so to arrange the drives and concourses that the public may enjoy the best possible views of the landscape, and to allow the public to participate in the military maneuvers.

The approaches from various parts of the city have already been described. In view, however, of the establishment of an artillery post on the high ground in the western part of the Presidio, it is thought that a belt line of cars should be introduced, both for the convenience of the post and the visiting public. But it should not penetrate far enough to obtrude on the view from the shore drive.

That part of the Outer Boulevard connecting the Presidio with Sutro Heights should be built now and the land next to the beach held, so that its treatment as a whole can be corrected.

There should be places off the road where people can lounge and enjoy the Golden Gate.

GENERAL TREATMENT

The scheme indicated on the plan aims at suggesting the most appropriate treatment, not in detail, but in general. It includes the enlargement of the present parade ground and the location of post headquarters centrally on its main axis; also the creation of a vast drill ground-the parade and drill grounds being connected by afore court into which will run the two main northern approaches.

PARADE GROUND

The parade ground should be inclosed by terraces of slight elevation, accessible to the public.

DRILL GROUND [image I13]

The drill ground is inclosed naturally to the south and west by slopes easily convertible into terraces and grass gradines, from which the public in large numbers may watch the maneuvers, the bay making a fine background for the spectacle.

It is proposed also to create a great terrace on the west commanding the unrivaled view of the Golden Gate.

These points of interest are connected with one another and with the main entrances by existing and proposed roads. It is suggested, however, that glades be opened through the forest (where they would not interfere with the fortifications), forming with the natural slopes fine vistas from point to point of interest.

PRESIDIO PARKWAY

It is conceded that the parkway between Thirteenth and Fourteenth avenues will connect with the winding road which now hangs on the south side of the Presidio hills. But, in addition to this, it should continue in vista straight to a monumental round point on the Presidio range and thence to the bay as directly as possible in the form of a glade to the parade ground.

At this monumental round point the winding road meets the road from the First avenue entrance and united in one avenue they run directly to the great terrace.

The Thirteenth and Fourteenth avenues parkway, connecting Golden Gate Park with the Presidio, should be a straight avenue, not a winding one, because there are already enough winding roadways in the park and a straightaway swing up and down hill will be more beautiful than a tortuous road.

At each end of the connecting parkway there should be a *Place*.

GOLDEN GATE OR CITY CEMETERY PARK

The abandoned cemetery on the headlands northwest of the Richmond district should be made a park, as proposed. It should be studied with regard to the Outer Boulevard at that point and a connection should be established between it and Sutro Heights. Great importance should be given to terraces or outlooks to the finest views.

SUTRO HEIGHTS

This park, open to the public, should be eventually acquired by the city. Its main approach will be Point Lobos avenue, which should be carried directly into the park and terminate in a court. On the north and south. axis of this court, at the highest point, a Casino should be placed. It should be as nearly as possible on the axis of the Great Highway.

From the court or plateau a series of terraces should be built leading in successive stages to the concourses, replacing the

present Cliff House.

The Cliff House should be condemned, removed and a concourse providing some slight shelter substituted, thus opening to the view the sweep of the headlands to the north and the ocean from the Cliff House road. This road is a link of the Outer Boulevard. It should be widened, its curves simplified, its grade adjusted and it should run between the concourse and the terraces, rising in successive steps to the court in front of the proposed Casino in Sutro Park.

TWIN PEAKS AND MERCED PARK

As indicated on the plan, Twin Peaks and the property lying around it, extending as far as the Lake Merced country, should be acquired by the city for park purposes. The privilege to use the Merced property should be obtained and restrictions should be made in regard to building.

The park areas are planned to include most of the highest points and those areas least adapted to building. The idea is to weave park and residence districts into interesting and economic relations; also to preserve from the encroachments of building the hill-bordered valley on the northwest and southeast running through the Rancho San Miguel land to Lake Merced, in order that the vista from the Peaks to the ocean may be unbroken. It is planned to preserve the beautiful cation or glen to the south of Twin Peaks and also to maintain, as far as possible, the wooded background formed by the hills looking south from Golden Gate Park.

This park area of Twin Peaks, which includes the hills that surround the San Miguel valley and is terminated by Lake Merced, is a link in the chain of parks girdling the city. The planting (for it ought partly to be planted), should be carried to a height on the north and south sides of Twin Peaks and sweep lower across its face as a great festoon from which Twin Peaks will rise with greater effect as the focal point of the city.

The forests on the hills enclosing the San Miguel valley should be cleared through its natural axis, leaving a clear sweep to lake and ocean. This is a superb vista toward sunset.

A lake, to serve as a reservoir, as will be described under "Water Supply," should be created west of the peaks, at the head of this valley, and perhaps the water might be carried in cascades to Laguna Honda or even to Lake Merced.

From the level contour drives many beautiful vistas will open. Terraces must be built, the trees cleared away in vista from them, and a special selection made of plunging views into the valley.

Bordering the lake and in part surrounded by it, are certain eminences. This spot in the heart of the valley would be an attractive place for public recreation buildings. But if they were too large they would disfigure the general beauty of the park.

From crest to crest of these hills might be cut forest glades, festooning from one to the other. The highest crests should be left free from trees and crowned with terraces.

FLORAL FESTIVAL

Twin Peaks ought to be not only a public park, but a center for great public fêtes in which the natural beauties of city and county would be the chief attraction. Every improvement directed towards this end would contribute to the growth and beauty of the city.

West from Twin Peaks would stretch the valley to the lakes and ocean. Here there would be already the forests of planted trees, themselves characteristic of California, and in the bed of the valley, flowing up under the trees, into the glades, from terrace to terrace and from hill to hill, masses of the most beautiful of California's fruits and flowers-some as permanent planting, some for f6te purposes and still others, sheltered in delicate structures, accentuating the natural lay of the ground by the terraces in which they are placed.

The sheet of water is both attractive and useful, and contour drives give plunging and intimate views of the whole composition.

The view to the east will be none the less striking. By day will be seen the avenues converging to the peaks, the terraced approaches and the girdle of hilltop parks; by night the chain of forest glades will be outlined in their undulations from hill to hill by permanent or temporary illuminations.

AMPHITHEATER [image I14]

To the north of Twin Peaks lies a natural hollow bounded by Clarendon and Parnassus avenues, Clayton and Stanyan streets. Here it is proposed to create an amphitheater, or stadium, of vast proportions. Natural slopes, which might easily be converted into grass terraces, surround it on three sides. Its southern side runs to an elevation of 800 feet and commands not only the field below, but a fine view of the Golden Gate beyond.

This amphitheater would recall by its location the stadium in the hills at Delphi, which overlooks the Gulf of Corinth, and the theater of Dionysos, at the foot of the Acropolis, from which the Piraeus and the Sea of Egina come finely into view.

In it might be held the horse show, polo matches, football, lacrosse. and other games.

VILLA GROUNDS

The gentler slopes and more sheltered valleys of the Twin Peaks and the adjoining hills will probably be utilized in time as villa properties. The proposed level contour roadways will adapt them to this use. In order to preserve the view, it is recommended that the city acquire a strip of land on the lower side of all roadways, thus forcina structures down the slope: or. by ordinances, building within 50 or 100 feet of the road might be restricted. In order to allow for villa sites it is suggested that the park space shall not approach nearer than 150 feet of the roads encircling the main hills, as shown on the plan. This applies particularly to the 600-foot contour road and the extension of Market street around Twin Peaks.

THE ACADEMY

The plans for Twin Peaks include a collective center or academy, which is to be arranged for the accommodation of men in various branches of intellectual and artistic pursuits. Here they will be grouped for independent study or collaboration and will enjoy the constant inspiration of ideal surroundings, an association the city will do well to cultivate.

It will consist of:

First, administrative headquarters, assembly, reception, lecture and dining halls, together with the necessary services; and

Second, small structures fitted for special work or study, provided with living accommodations and connected with the central group by easy approaches.

These structures might be grouped under the three heads of letters, science and art. A little open-air theater, after the ancient Greek model, would form part of this scheme.

The site recommended for this academy is on the southeast slope of Twin Peaks, as shown.

THE MATERNITY

It is suggested, as shown on the plan, that choice be made of a site for a Maternity. It is thought that the influence of such an establishment, in surroundings of the most ideal character, yet not far removed from the city, would be of great moral value.

THE ATHENÆUM [image I15]

High in the hills grouped about the Twin Peaks, yet sheltered by them, it is proposed to establish an Athenæum.

Its natural site is the termination of the great vista from the hills north of Twin Peaks to the Merced country and the ocean. The orientation on this axis is a good one, facing neither the prevailing winds of summer nor winter.

The Athenæum, so called, should receive some few of the greatest works of art. It would consist of courts, terraces and colonnaded shelters. These latter should be arranged after the manner of the great Poecile of the Villa Hadrian. This consists of a wall so built as to collect the warmth of the sun and afford protection from the wind. On either side of the wall is a colonnade with a covered promenade where visitors may walk in the sunshine or the shade without being bothered by the wind. There should also be protected or colonnaded terraces commanding the principal views of the city and park land. These, too, might be modeled on similar terraces in the Villa Hadrian overlooking the Vale of Tempe.

The central court, as shown on the main axis, is the key to this composition and would be the setting for the principal monument.

The motive of this monument should be worthy of the spot, the moral and geographical center of the city. It would take the form of a colossal figure symbolical of San Francisco. Together with the main terrace above which it is placed it would hold the eye from every part of the great glade that sweeps down to the Laguna de la Merced.

BERNAL HEIGHTS

Part of Bernal Heights is ill adapted to building. It is proposed to create a park embodying that part and crowning the entire hill. Ample terraces at various levels should be constructed and formally planted, to give value to the more romantic hillside growth and emphasize the importance of the outlook. At the summit there should be a shelter of delicate construction. The planting should begin at the base with cypress and other trees of good size and should be graded to

smaller varieties at the higher points. There should be a playground with an open-air gymnasium, on the northern slope, and a children's play-terrace above it, as shown.

POTRERO HEIGHTS

A park in the poorer district of the Potrero is a necessity, and it is proposed to create one on the higher land. It should be studied like Bernal Heights park, with terraces and a shelter at the summit. Like Bernal Heights park, too, it should include a playground with an open-air gymnasium and a children's play terrace.

ISLAIS CREEK PARK

[image I16]

The valley through which Islais creek runs presents a fine opportunity for a parkway similar to Stony Brook in Boston and Rock Creek in Washington.

The flow of water from Mission street to the bay is sufficient to warrant its reclamation and the creation of a park about it. A narrow strip of land on either side should be purchased for this purpose. A drive should follow each slope, occasionally bridging the creek.

The boundaries of this parkway should be determined so as to include not only what is essential for its construction, but also, in places, certain pieces of land that now form an important part of the valley landscape and which would be marred by private dwellings.

VISITACION PARK

It is proposed to acquire land for park purposes on the southern range of hills, as shown. Part of this would be embraced in Visitacion Patk.

This park is to be created in the Bay View District, west of Thirty-third avenue south and east of Railroad avenue. It would include hill and shore and tide lands and would present many attractions. Its special treatment would include tropical planting (which the fine climate makes possible) and the emphasis of its shore scenery. Where it runs to the water edge there should be a yacht harbor, baths, etc.

UNIVERSITY MOUND PARK

This park would present equal advantages. It also would admit of a treatment including luxuriant vegetation. Advantage should be taken of the reservoir, which could be used in vista as a mirror for the park.

HUNTER'S POINT PARK

This park, absorbing the higher land, should be treated with level contour roadways and terraces. These should also be applied to the two foregoing parks.

LAKE VIEW PARK

The purpose of this park is stated in its name. Lying as it does close to the great park land of the lake valley, it should be restrained in size and arranged, as shown, to take full advantage, by means of terraces, of the view of the Laguna de la Merced.

General Recommendations

AN ART COMMISSION

It is strongly recommended that an art commission be provided by charter amendment to control all matters especially pertaining to civic art. A partial list of questions that should be submitted to it follows:

- 1. Electric and gas lamps.
- 2. Post boxes.
- 3. Fire-alarm boxes.
- 4. Safety stations.
- 5. Street name plates, etc.

To this commission should also be submitted those things which, not in themselves objectionable, tend, by lack of artistic expression, to degrade the appearance of the city, such as the following:

- 1. Electric signs. These should not pass a certain height; none with intermittent lights should be tolerated.
- 2. Shop fronts and shop signs.
- 3. Bill boards.
- 4. In regard to domestic architecture [image I17], the general treatment of terraces and bulkhead walls on the street line. These should be studied for their general effect on the unity of the block and some control over this should be exercised by the Art Commission. The disposition recommended as contributing most to the effect of both streets and house fronts is that in which the concrete sidewalk proper is bordered by a strip of ground, grass or other planting--the inner border being continuous with the garden planting in front of the house--and in the case of terracing, a slope adopted in such a manner that the house front plantings appear to flow into the streets, making of them veritable parked ways. If necessary a light fence may be carried on the frontage line. Where high bulkheads are a necessity vines should be grown-the bulkheads broken above by balustrades allowing the vines to project.

ADORNMENT OF STREETS

This must result, in the first place, from a careful study given to the practical requirements, such as pavements and curbs, sidewalks and safety stations, lamp posts and letter boxes; and, in the second place, from the regulation of the heights and architecture of structures and commercial signs; and in the last place, from commemorative monuments, fountains, etc.

SETTING FOR CHURCHES, SCHOOLS, ETC.

Public and semi-public institutions--churches, schools and the like--should be set back from the sidewalk. This treatment is based on convenience and the rights of neighboring property and will insure proper dignity of approach. If necessary, an ordinance to this effect should be passed.

TREE PLANTING IN STREETS

San Franciscans object to trees principally because they shut out the sunlight. But in striving to obtain as much sun as possible the city has exposed itself to greater evils. The most objectionable features of San Francisco are the wind and the accompanying dust; the planting of trees would in a measure remove both of them.

Our streets, exposed to the wind, are chilly and uncomfortable, despite the heat of the sun. The protection afforded by trees would make the streets -the sidewalks especially-warmer than they are now.

It is probable that much of the objection to trees has arisen from the use of those of too great growth, like the eucalyptus; hence, it is necessary that the species be carefully selected. Trees of smaller growth, like the black acacia, the pepper tree, the locust or the palm, might be used. Care should be taken to select the trees best adapted to the different localities.

Hedge-like tree borders to all the wider streets, not made up of scraggly growths, but solid, formal foliage, will add elegance and do away with the effect of dreary stretches of inharmonious architecture. This treatment is strongly recommended.

Apart from these practical considerations no argument is needed to show the beauty imparted to streets by tree planting. Their general clothing effect is admirable, particularly in a hilly city, where they soften the harshness of the sky-line on the summits of the hills as seen in perspective.

The adornment of the streets by means of shrubs, vines and flowers would conceal the ugliness of fences and steps, as well as incongruities of facade and would give uniformity to whole blocks.

CORNICE HEIGHTS

Around all public places and along all avenues and boulevards within the business district where building fronts rise directly from the sidewalk, a uniform cornice height should be observed.

This is imperative with regard to all building frontages on the circuit boulevard known as the perimeter of distribution and the radial arteries within its limits, constituting the Civic Center.

It is also recommended that the cornice height of shop fronts be uniform throughout. This at least should be enforced on all arteries not included in the Civic Center.

The cornice height for the Civic Center should be 80 feet, taken at Market street and Van Ness avenue.

PAVEMENTS

Pavements, both in regard to material and width, should be adapted to the localities in which they are laid. The nature and extent of the travel is the governing consideration, the wholesale, retail, residence and suburban districts each requiring a specific kind of pavement.

In regard to their width it is suggested that, while great width is necessary in the busy districts, in residence streets where there are no cars the roadway may be narrowed, thus giving additional opportunity for planting.*

*See report, "The Street Paving Problem of Chicago," by John W. Alvord, C.E.

USE OF STATUARY IN PARKS

The use of statuary in parks should invariably be limited to the squares, round points and vistas of a formal character, thus contributing to the effect of contrast obtained by the use of the formal with the romantic.

CUTTING INTO HILLS

Where this follows a well-defined plan of terracing and improvements, it might be permitted, but where it is done simply for immediate commercial gain, it constitutes an affront to public taste and an infringement of public rights which should be strictly prohibited. That part of the 600-foot elevation level contour road around Twin Peaks, constituting Lincoln avenue should be carefully preserved from the encroachments of quarries. This road is an important factor in the proposed treatment of the hill.

THE SMOKE NUISANCE

San Francisco is happily placed in regard to its smoke-producing section, for, as a general rule, the factories are to leeward of the prevailing westerly winds. The building of factories should therefore be discouraged on the north side. However, there are occasional southerly winds, and these blow the smoke back over the city. On this account it would be advisable to place those concerns whose smoke is particularly disagreeable or injurious as far to the south as possible. In

particular it is suggested that the reduction plant be moved farther south as time goes on.

RESTRICTION OF HEAVY TRAFFIC

A complete system of traffic regulation should be evolved. The aim should be to facilitate communication, avoid congestion and protect the street surfaces. This should be done in such a way that--to cite a typical instance--the general flow of traffic on certain streets may be in one direction and on parallel streets in another.

As the boulevards are created the heavy traffic should be restricted and on some of them not allowed at all.

THE HOSPITALS

LOCATION

A new City and County Hospital is urgently needed. Part of the site of the present one will be absorbed by the proposed parkway from Twin Peaks Park to Potrero Park. In case the same neighborhood is considered to be the most advantageous for the new hospital, it is suggested that more land be acquired on or near the present site.

But if a different location is deemed advisable, it is suggested that the new City and County Hospital be built on the site of some one of the abandoned cemeteries.

Laurel Hill Cemetery could well be used. The large tract of ground available there and the cheerful character of the outlook are considerations that easily outweigh the advantage of a location in the warmer belt. The City and County Hospital being in no way intended for emergency cases, facility of approach, which would otherwise be demanded, is of secondary importance.

The proposed site near the present Almshouse is considered inaccessible.

In any case the hospitals should be placed contiguous to the parks--in the case of the larger parks, at their borders--in order that they may benefit by the salubrity of the atmosphere.

THE ALMSHOUSE

It is proposed to remove the Almshouse from its present location in the San Miguel valley. This section is to be a great parkland extending from Twin Peaks to the ocean. Under the circumstances the presence of the Almshouse will be altogether undesirable. It would be a blot on one of the fairest vistas the hills present.

Such an institution belongs on the outskirts of a city and it is suggested that it be moved as far to the south as possible. A site might be found for it in Sunnyside in the neighborhood of the County jail.

THE CEMETERIES

Those cemeteries lying around Lone Mountain constitute a block to the city's progress and circulation to the west. It is suggested that they be gradually absorbed, partly as streets and partly as parks. Or they might be made the site for public institutions requiring ample setting, such as schools, hospitals, etc., as already suggested.

As to those lying along the main route to the south below Colma, they should be kept back from the ground immediately bordering the route and made to develop toward the hills. This will allow the use of the land along the main route forother purposes.

ORDERLY ARRANGEMENT

In planning a city of the dead attention should be given to orderly arrangement. The haphazard appearance so characteristic of most cemeteries might well be eliminated by making parks of them. In the portion devoted to burial purposes a minimum space should be allotted to each grave. In the center of this section, composed architecturally, would be the chapel or crematorium; the visitor approaching the burial space through the parkland and finally reaching the chapel.

This arrangement leaves the greater part of the cemetery available for fine promenades of cypress and pine suggesting by their natural beauty thoughts of consolation and peace. There is no reason why a cemetery should be made a place of gloomy meditation. Such, however, it usually is and must be unless it is treated in such a way as to remove the overemphasis of the actual graves.

WATER SUPPLY

The water supply of San Francisco will eventually be obtained from the Sierras. As it will be limitless the reservoirs should be vast and designed to be in themselves a feature of the city. They should be placed at such a height that the water may be used for fire purposes, fountains and water works of all descriptions.

At some extra cost a superb effect might be produced by using a number of reservoirs at successive heights. The water, arriving at the highest point through a triumphal entrance, would fall from one level to another in cascades, thus producing a veritable "Chateau d'Eau." These reservoirs at different levels would supply corresponding heights in the city and the water would be aerated by means of the cascades.

The main reservoir should be placed at the western foot of Twin Peaks, as shown and as already described under "Twin Peaks Park," and two dams should be built to take advantage of the natural hollow. The reservoir should be vast in size in order that it may hold a reserve supply for the entire city in the event of an accident to the conduits.

It is suggested that the point of arrival be placed on the saddle east of Blue Mountain, the water following in its descent the natural flow of the valley.

In case a reservoir is built on the site already proposed, north of Twin Peaks, it should be designed in such a way as not to prevent the ultimate construction of the proposed Athenaeum. The whole system of cascades already proposed for the other site might ultimately adjoin this Athenaeum. Coupled with it they would contribute to its effect as a termination to the great glade stretching to the Laguna de la Merced and the ocean beyond.

Signed:

Mundbemett,

Approximate Areas of the Large Parks of San Francisco

Acres EXISTING PARKS 1400.00 PROPOSED PARKS

- 1. Panhandle Extension 34.40
- 2. Mission Parkway 68.80
- 3. Potrero Parkways 25.75
- 4. S. San Francisco Parkway 28.24
- 5. Eighth Street Parkway 10.10
- 6. Telegraph Hill Park 31.20
- 7. North Beach Parkway 38.15
- 8. Islais Creek Park 323.24

- 9. Potrero Park 237.70
- 10. Bernal Heights Park 415.51
- 11.Laguna de la Merced and Twin Peaks Parks...4764.00
- 12. Ocean Shore Parkway 265.16
- 13. Golden Gate Shore Park 287.71
- 14. Presidio 700.00
- 15. Presidio Parkway 27.55
- 16. Hunter's. Point Park 274.50
- 17. Visitacion Park 332.03
- 18. University Mound Park 218.00
- 19. Cemeteries and Lone Mountain Park 117.96

Total area 9600.00

Small Parks and Playgrounds

APPROXIMATE AREAS

Acres

- 1. Playground N. of Washington Square 5.8
- 2. Playground at North Beach 32.5
- 3. Playground at Castro and 22d Streets 12.6
- 4. Playground at 18th and Dolores Streets 14.2
- 5. Playground at 7th and Harrison Streets 11.0
- 6. Playground at 8th and Channel Streets 22.4
- 7. Playground at R and 10th Avenue S 18.2
- 8. Playground at F and 15th Avenue S 46.2
- 9. Playground at Paul and Railroad Avenues 53.7
- 10.Playground at Water-Front and New York Sts.. 21.6
- 11. Parkground at Vernon and Sargent Sts 7.0
- 12. Ocean View Square 9.8

Total Acreage 255.6

Acres

Large Parks-approximate area 9600 Playgrounds-approximate area 255

9855

9855 acres with a future population of 2,000,000 === 200 people per acre.

Historical Sketch of San Francisco

By JAMES D. PHELAN

PRESIDENT OF THE ASSOCIATION FOR THE IMPROVEMENT AND ADORNMENT OF SAN FRANCISCO, WITH SPECIAL REFERENCE TO TOWNSITE, EARLY PLANS AND PUBLIC RESERVATIONS.

San Francisco has been greatly praised for the beauty of its situation, but apart from that, its site was a wind swept and sandy peninsula and it required much labor, not always well directed, to make it a habitable place. James Bryce in his "American Commonwealth," written in 1889, says: "Few cities in the world can vie with San Francisco either in the beauty or in the natural advantages of her situation; indeed there are only two places in Europe-Constantinople and Gibraltar-that combine an equally perfect landscape with what may be called an equally imperial position;" but Don Pedro de Alberni

reporting, in July, 1796, to the Viceroy of Spain, states that there is little wood on the peninsula of San Francisco, no water nor arable lands, and that, therefore, in his opinion it is the "worst place or situation in California for the establishment of such a villa as is proposed by the Señor Contador, Don Joss M. Beltram." (Dwinell's Colonial History. Addenda p. 18.)

The location of cities is not determined, however, by selection so much as by events. Yerba Buena, the original name of the port of San Francisco, was located in a sheltered cove, between Telegraph and Rincon Hills, with deep water off shore, convenient to the Golden Gate, or narrow entrance from the sea; but the only back country was the stretch of land between the ocean and the bay extending southerly into Santa Clara Valley.

It can be well understood how many pioneer settlers, among them General W. T. Sherman and Thomas 0. Larkin, United States Consul at Monterey, believed that the principal city on San Francisco bay would spring up at the head waters of navigation near the confluence of the great rivers of the Sacramento and San Joaquin which debouch into the bay at or near Benicia. Back of Benicia was the richest mining country, and river navigation was the familiar means of transportation.

But Benicia, auspiciously begun, has made no progress in half a century and is still a mere village, while San Francisco is a world city of commanding importance-the chief port of the United States on the greatest of the world's oceans.

Why the one was preferred over the other shall never be known--sufficient to say, San Francisco found favor in the eyes of the men of commerce and trade before the days of railroads; had, however, the western railroads been under way at that period (they did not come until 1867) there might have been a different story to narrate, for San Francisco, for the most part, is accessible to transcontinental lines from the mainland shore of the bay only by means of ferries-usually an impediment to traffic. But some cities, predestined to greatness, overcome all impediments and so prove their necessity and fitness.

General Sherman tells in his Memoirs (p. 55) how Dr. Semple and others, in 1847, believed that the great city of the Bay of San Francisco would rise on Carquinez Straits; how General Vallejo gave them title to a league of land on condition that the city should bear the name of Vallejo's wife, Francisca; how, soon after the name of Yerba Buena was changed to the City of San Francisco, by Alcalde Bartlett, in order to checkmate the founders of Francisca, thus forcing them to rename their townsite, Benicia, the second baptismal name of the Sefiora Vallejo. Now, this is what General Sherman says: "I am convinced that this little circumstance was big with consequences. That Benicia was the best natural site for-a commercial city I am satisfied; and had half the money and half the labor since bestowed on San Francisco been expended at Benicia, we should have at this day a city of palaces on the Carquinez Straits. The name of 'San Francisco' fixed the city where it now is, for every ship in 1848-49, which cleared from any part of the world, knew the name of San Francisco not Yerba Buena or Benicia, and consequently ships consigned to California came pouring in with their contents and were anchored in front of Yerba Buena, the first town."

General Sherman understood surveying and might have attained the first rank as a "builder of cities" if his "bump of location" were more pronounced. He confesses to surveying Colonel J. D. Stevenson's newly projected city "New York of the Pacific," situated at the mouth of the San Joaquin river, for which he received \$500, and ten or fifteen lots, enough of which he sold to make up another \$500, and abandoned the balance. This city met the fate of numberless other projects about the bay. (Memoirs p. 74.)

There must be some magnet in the site of San Francisco. As Bret Harte sang of the metropolis:

"Thou drawest all things small or great, To thee beside the western gate."

San Francisco (when R. H. Dana, Jr., looked upon it in 1835) was a hilly and barren waste. The pioneer in city building had something to subdue. By him the sand-dunes were dumped into the cove below Battery and Market and Montgomery and Washington streets, making a new shore line, reclaiming many acres of land from the bay and giving deep water for the wharves; but the conspicuous fault of the men of that time was perhaps a lack of esthetic sense, for instead of circling the hills with roads, rectangular blocks were laid out on their slopes. Furthermore, the city suffered from the confusion arising out of land litigation. When California was ceded by Mexico to the United States, existing property rights had to be respected, but these rights were hard to determine. It was the practice of Spain to settle its Pacific colonies by the establishment of missions, representing the religious branch; presidios, the military authority, and pueblos (limited to four square leagues), the town or civil government. The pueblo lands of the city were sacred, and it has been decided that they were "held in trust for the inhabitants," so after squatters and judgment creditors against the city had taken possession of much public property, they were finally compelled to compromise their alleged claims by the assertion of the city's pueblo rights. (Harte vs. Burnett, 15 Cal. reports, 1860; U. S. Supreme Court, Townsend vs. Greely, 1866.) In 1856 and in 1865 the city was given the "Van Ness Ordinance" and other municipal enactments by which the public parks, places, school and fire lots and streets were finally confirmed to the people out of the public domain. But first, what is the history of Spanish

and Mexican dominion?

After conferring plenary powers on viceroys and "presidents of my royal audiences" to sell uncultivated lands' the Spanish King, in 1754, added this wholesome and provident restriction, to which is due the little that the city inherited in the way of public lands: "But in regard to lands of community, and those granted to towns for pasturage and commons, no change shall be made; the towns shall still be maintained in possession of them." (Wheeler's Land Titles, p. 4.) They were inalienable. (Ibid.) By the laws of the Indies it appears that Spain was wise and liberal in its policy respecting the founding and planning of towns. "The viceroys and governors, being thereto authorized, shall lay out for each town or village the lands and lots which they may want. As the mission settlements are hereafter to become cities, care should be taken in their foundation that the houses be built in line with wide streets and good market squares, etc." Power was granted to commandants to designate common lands. (Ibid.)

After the acquisition of California by Mexico in 1821, the ayuntamiento (the council which Spain set up in its muncipalities), was authorized by the Territorial Assembly to grant lots 200 varas back from the beach, a restriction designed to save the harbor front for the common benefit.

Jacob P. Lesse, who left Los Angeles for better commercial prospects in San Francisco, built in 1836 the first house erected by an American on the West line of the present Dupont street. (An Englishman, W. A. Richardson, however, had preceded him by one year, but had built a mere shanty.) The cove of Yerba Buena had not at that time been surveyed but was used as a landing-place by ships trading in grain, hides and tallow-20,000 hides and 2,000,000 pounds of tallow having been exported in one year. Exclusive of the Indians, there were but sixty persons living at the Mission (founded October 9, 1776) and fifteen soldiers at the Presidio.

This Mission was called San Francisco de Assis; or, sometimes, de Dolores. The Mission fathers of the Franciscan order, who gave the name of San Francisco to the bay in 1769, which they had discovered from the land, and to which they believed they were led by the patron of their order, St. Francis, converted the native Indians to Christianity. The Indian population in 1802, according to the authority of Humboldt, was, male and female, 814. They were as low as any known race in the scale of humanity, but they were patiently taught useful arts. The Mission accumulated surprisingly large flocks of sheep, herds of cattle, horses and grains. In 1825 it was credited with 76,000 head of cattle and 79,000 sheep, and there was a village at the mission which Captain Benjamin Morrell estimated to contain 500 inhabitants. The Indians were dispersed and disappeared after the secularization of the missions by Mexico in 1833, and the lands and property of the fathers were confiscated to be regranted to settlers.

In 1837 a law was promulgated for the government of pueblos which remained in force until July 7, 1846, when California was taken by Commodore John D. Sloat. Two days later the American flag was raised in the old plaza of Yerba Buena, now called Portsmouth Square, in honor of the United States ship, then commanded by Captain J. B. Montgomery, the flag-raiser, whose name was given to the principal thoroughfare.

It was as early as the Spring of 1839, however, that Governor Alvarado directed the alcalde, Francisco Haro, to make a survey of Yerba Buena and in the fall of the same year Juan Vioget, a surveyor, made the first regular survey and plan of what is now San Francisco. That survey merely covered the area between Pacific, Sacramento, Montgomery and Dupont streets. It may be mentioned in passing that in 1835, W. A. Richardson claims to have made a rough plan of a small area by official authority. (The United States vs. Joss Y. Limantour. Transcript of record p. 21 et seq.) But it is gratifying to note, even at this period, in the midst of confusion, that the germ of artistic planning was not foreign to the minds of the founders, although it did not bear abundant fruit. In making grants of house lots, it was ordered that "they shall be in as good order and arrangement as possible, and as the situation of the place may require, in order that the streets and plazas which may be formed may have, from the beginning, proper uniformity and harmony."

The wagon-road to Yerba Buena from the Mission was built in 1838. Then the village slumbered until awakened by the guns saluting the flag and, a little later, by the clarion cry of "Eureka!"

In March, 1847, nine months before the discovery of gold, General S.W. Kearny, after whom Kearny street is named, then Military Governor of California, ordered the sale at auction of beach and water lots, excepting those reserved by the Federal Government, "for the benefit of the town of San Francisco." jaspar O'Farrell, a surveyor, was employed to lay them out which he did to the number of 444, between Rincon and Telegraph Hill, in size 45 feet 10 inches by 137 feet 6 inches. These lots were designated on the official map made by Wm. M. Eddy, city surveyor. Another survey was subsequently made of 328 more lots by O'Farrell, who in trying to reconcile his work with that of Vioget experienced considerable difficulty. Vioget's lots had angles, obtuse and acute, which had to be brought into the uniform plan so that streets would cross each other at right angles. O'Farrell proposed to widen Dupont and Kearny streets, laid out by Vioget, but the expense was considered too great. Many years later these streets were widened at a large cost, the burden falling on the property one-half block distant east and west from the line of the improved street. Kearny street was widened from 45 to 75 feet, the 30 feet having been taken from the west side at a cost of \$579,000. Damages and benefits were assessed by a commission.

Dupont street was widened in 1878 in the same manner and renamed Grant avenue. Montgomery street was opened to Howard street, and Montgomery avenue, a great diagonal thoroughfare, was cut from Montgomery and Washington streets northwesterly to the bay--the cost of which has never been met on account of fundamental irregularity in the issuance of the bonds. None of these expenses were assumed by the city but were expressly made a district charge and the property of the district was made liable, under a prescribed procedure. It is unjust to put the whole burden of such improvements on a small district where the city is also a large beneficiary.

The scandal arising out of the Dupont street and Montgomery avenue widening and extension bonds has been an injury to the city's credit, and yet the city is not responsible, and before the bonds were issued it expressly disavowed responsibility. The bond buyers were obliged to look to the regularity of the proceedings of the commissioners charged with the duty of issuing the indebtedness.

Jaspar O'Farrell also delineated Market street-an avenue which is unique among city streets in that it seems, like a great river, whose flow is augmented by many tributaries, to drain all other streets. It was given its direction by the respective locations of the town and the Mission, which it practically connected. The survey made south of Market street bore but little relation to that on the north. The historian, John S. Hittell, says that "O'Farrell correctly appreciated the importance of making the main streets in the southern part of the town agree in general direction with a route followed by people going from Yerba Buena Cove to the Mission." That was well enough, no doubt, for his period, but since then the south side has developed on independent lines, irrespective of the Mission, and it is necessary to connect it more intimately with the north side by opening new streets and diagonals.

At the period of the O'Farrell surveys the population of San Francisco was shown by a census to be four hundred and fifty-nine. This number did not include soldiers nor the inhabitants of the Mission-village of Dolores.

Then came the discovery of gold in January, 1848. The population increased by leaps and bounds. O'Farrell's lots were all sold, and, in October, 1849, the ayuntamiento ordered Eddy to extend the survey to Larkin street north of Post street and south of Post to Leavenworth and Eighth streets. One hundred-vara lots sold for \$500, and fift -vara lots for \$200.

In 1850 a franchise was granted for a plank wagon-road from California and Kearny to Fifteenth street, by way of Mission street to the Mission Dolores. Mission was favored over Market street because the latter from Second to Fifth street was covered by a high ridge of sand. There was a deep cut in the sand hills at Kearny and Post streets where tolls were collected. This road did not become free until 1858.

In 1851, Congress created the land commission to settle land claims in California. In taking the country, Commodore Sloat had proclaimed that persons in peaceable possession under "color of right" should be protected in their holdings. This promise was ignored by the Act and the result was that squatters entered upon lands in and about the city and became a political power. The native California rancheros lost half their holdings to the lawyers and the other half in living during the litigation, and awaiting for a patent to issue-and so the Noe, Bernal, de Haro and other grants in or near San Francisco were dissipated, just as the time limit set for the filing of claims before the commission was about to expire, in March, 1853, the Limantour, Santillan and Sherrebeck claims were filed for nearly all the property south of California street and west of Second, which after long litigation, were rejected; and Dr. Peter Smith, for medical services to the city, had a sheriff's deed following a judgment on much city property, which ultimately was invalidated by the courts in so far as it affected pueblo lands; but other properties were confirmed to him.

The boundary line of the City of San Francisco, as fixed by the act of the Legislature, approved April 15, 1851, reincorporating the city, was as follows:

On the south by a line parallel with Clay street, two and one-half miles distant, in a southerly direction, from the center of Portsmouth square, on the west by a line parallel with Kearny street, two miles distant, in a westerly direction, from the center of Portsmouth square. Its northern and eastern boundaries shall be coincident with those of the County of San Francisco (i. e. the bay).

The westerly boundary line so fixed coincided, nearly, with what is now Devisadero street, and the southerly line with Twenty-first street.

By an act of the Legislature, passed March 11, 1858, Ordinance No. 822, passed by the Common Council of the City of San Francisco, June 20, 1855, was ratified and confirmed. By this ordinance the city relinquished all claims to lands west of Larkin and Johnston (Ninth) streets, and within the boundary line, as fixed by the act of 1851, to those persons, and their successors, who had been in actual possession thereof from January 1st, 1855, to June 30, 1855, and as to those lands lying east of said streets and above high-water mark, to those persons who deraigned title from grants made by the alcaldes or municipal authorities of the former pueblo.

By section 5 of the ordinance the city reserved the right to select and reserve such parts of the lands lying west of Larkin and Ninth streets, and within said boundary line, as might be necessary for public purposes, such as school houses, engine houses and squares, and in pursuance of such plan another ordinance, No. 845, was passed September 27, 1855, and

likewise ratified by said legislative act, providing for a commission to prepare a plan of streets, squares and public building lots within this portion of the city.

Such a map was accordingly prepared (since known as the Van Ness map), and by another ordinance, No. 846, passed October 15, 1856, likewise ratified by said legislative act, it was "declared to be the plan of the city, in respect to the location and establishment of streets and avenues, and the reservation of squares and lots for public purposes in that portion of the city lying west of Larkin street and southwest of Johnston (Ninth) street," as defined by the charter of 1851.

By an act of Congress, approved July 1, 1864, such ordinances, and the act of the Legislature ratifying them, were referred to and approved, and the United States relinquished all claims to the lands delineated on said map for the uses therein respectively designated.

The rights of the city to its public reservations thereby became fixed and determined, so far as that portion of the city lying east of Devisadero and north of Twenty-first streets was concerned.

As to the lands outside of the charter line of 1851 (i. e. west of Devisadero street and south of Twenty-first street), no action was taken by the city in the matter of confirming the title of private persons or making reservations of land for public purposes until 1868, when ordinance No. 800, approved January 14, 1868, was passed by the supervisors. This ordinance, which was confirmed by an act of the Legislature approved March 27, 1868, provided that the supervisors should immediately proceed to subdivide into blocks such portions of the city and county lying outside of the charter line of 1851 as they might deem expedient, and to make necessary reservations of lands for public building sites, squares and a park. In pursuance of this plan, the Committee on Outside Lands of the Supervisors caused to be prepared a map of that portion of said lands lying north of the Rancho Laguna de la Merced and the San Miguel rancho and of Islais creek not reserved by the United States, whereon were delineated streets, and reservations for school houses, engine houses, a cemetery, public squares, a city and county hospital and Golden Gate Park. Such map, so prepared, was finally approved and adopted by the supervisors as the city map by ordinance No. 823, approved July 24th, 1868, and has since been known as the Humphreys map.

By said ordinance No. 800 the title of the city to lands outside the charter line of 1851, and not embraced in Spanish grants, such as the San Miguel rancho, nor reserved by the United States, nor by the city for public use, was relinquished to such persons who were in actual possession thereof on March 8, 1866, and had paid taxes thereon for five years next preceding July 1, 1866.

The title to this territory was thereby settled and fixed, and the right of the city to public property lying therein determined.

All of the other lands lying outside of the charter line of 1851 are embraced within what were originally Spanish ranchos, the title to which was derived directly by grant from the Spanish or Mexican governments, namely, the Rancho Laguna de la Merced, San Miguel Rancho, Rancho Rincon de las Salinas y Potrero Viejo, and the Rancho Canada Guadalupe Rodeo Viejo y Visitacion. Various persons and corporations deraigning title through these different grants at different times filed and recorded maps of tracts lying within their boundaries, whereby the streets thereon delineated were dedicated to the city, the most prominent of these being the Horner's addition, O'Neil and Haley tract, and the South San Francisco Homestead Association.

I quote John S. Hittell on the disposition of public lands, which presented the greatest opportunity the city has ever had to make every reservation necessary for its park system and civic uses, and although the question was discussed and, even, a Park plan procured from the greatest of American landscape gardeners, Frederick Law Olmstead, the city council, to a great degree, may be said to have been remiss. It did make reservations, including the Golden Gate Park, which should probably -nitigate one's final judgment. The criticism seems to lie against the fact that the council did not reach the possibilities of the occasion to make a city unparalleled in beauty, with boulevards, public places, parks and playgrounds, proper sites for museums, libraries and other utilities, which were well within its grasp. Mr. Hittell tells the interesting story thus: "The title of the city to about four thousand acres of land west of Larkin street having been perfected, ordinances were passed to convey it to the parties in possession and to give them deeds for it. In 1853, the city as successor of the pueblo of Yerba Buena, presented its claims to the federal land commission for four square leagues, about seventeen thousand acres, under the Mexican law, giving so much for common or other public purposes to every pueblo or town. The claim was confirmed in 1854 by the land commission for about ten thousand acres, including all that part of the peninsula north of the Vallejo line, which started near the intersection of Fifth and Brannan streets and ran through the summit of Lone Mountain to the ocean. Both parties, the city on one side and the land agent of the federal government on the other, appealed from this decision, and in course of time the case reached the federal circuit court, which on the eighteenth of May, 1865, filed a decree confirming the claim to the city to four square leagues above high water mark, 'for the benefit of the lot-holders under grants from the pueblo, town or city of San Francisco, or other competent authority, and as to any residue, in trust for the use and benefit of the inhabitants of the city.' An appeal was taken from this decision on behalf of the federal

government to the United States Supreme Court; but on the eighth of March, 1866, Congress passed an act confirming the decree, and granting to the city all the title of the United States to the tract described in the decision of the Circuit Court, with the exception of lands needed for federal reservations, subject to the conditions that all of this land not needed for public purposes, or not previously disposed of, should be conveyed to the persons in possession. The only opposition to the city claim recognized by the law was that by the United States, and when Congress granted the federal title to San Francisco, there was no basis for litigation, so the United States Supreme Court dismissed the appeal, and the decree of the Circuit Court stood as the true basis of the title. That decision gave the land not already disposed of 'in trust for the use and benefit of the inhabitants of the city'; the act of Congress gave it for the benefit of 'the parties in the bona fide actual possession thereof.' The inhabitants were many; the people in possession were few, but they had money, political influence, organization, and the Legislature passed on act providing that everybody in possession of not more than one hundred and sixty acres, should keep it all. The supervisors passed the Clement ordinance recognizing the ownership of the people in possession, and the McCoppin ordinance, giving deeds to them. Thus a domain which might have been sold for millions of dollars, or given in small lots to ten thousand poor citizens, anxious to secure homes, was bestowed upon a few. The giving of such large areas was not in harmony with the town system of Mexico, and the possessory titles within the limits of the Pueblo claim were void under the American law; nor was their recognition consistent with sound public policy, but it received the sanction of the legislatures, councils and courts. The city out of all this vast domain reserved a park of one thousand acres, mostly drifting sand, and some lots for public squares and buildings.

Lafayette Park, for instance, was designated and delineated as a public square, and by legislative acts was irrevocably dedicated to such purpose. The land so selected had been in possession of its claimant as far back as 1855, before the Van Ness map was made. On December 17, 1864, he commenced an action in the 4th District Court against the City and County of San Francisco to quiet his title to certain designated portions of said square, and final judgment was rendered in his favor, December 25, 1867, the principle upon which the decision was based being that it was not within the powers of the commission, which prepared the Van Ness map, to set apart for public use more than one twentieth of the land in possession of any one person, which was done in this case. The Supreme Court held that this judgment, while erroneous in point of law, was binding upon the city under the principle of res adjudicate, not having been appealed from. (76 Cal., p. 18, and 93 Cal., p. 25 1.)

The situation as to the Hospital lot, so called, now in part, Duboce Park, and Mission plaza, now wholly in private ownership, is practically the same, legally, as that of Lafayette square, similar judgments having been rendered in each case. (See Opinions of City and County Attorney Creswell, pp. 325, and 423.) In other words, the neglect of city attorneys in the earlier days lost to the city much valuable property. They failed to put in an appearance and allowed judgments to go by default.

Even the harbor of San Francisco was, in 1861, awarded by a corrupt Legislature to a private corporation to collect wharf tolls for fifty years, but the measure was vetoed by the then Governor Downey as Governor Purdy before him had prevented the extension of the wharf privileges then in private hands.

The "outside land" reservations referred to comprise 1,347.46 acres out of a total acreage of 8,400, distributed as follows (see Municipal Reports, 1867-8):

Golden Gate Park 1,049.31 acres

Buena Vista Park 36.22 acres

Public Squares 35.46 acres

Other Reservations 21.25 acres

Cemetery 200.00 acres

91 School lots 30.13 acres

32 Engine lots 2.31 acres

The miscellaneous reservations were for lots for such purposes as the Academy of Sciences, Foundling Asylum, City Hall and Library, County jail, Home for Inebriates, Home for Veteran Soldiers, Hospital and Ladies Relief Society, all beyond Devisadero street west.

There was practically no dispute among the members of the Board of Supervisors as to the minor reservations, but the question of a greater or smaller park, its dimensions, direction and form, divided the Board.

The majority of the outside lands committee favored a 1000-acre park which should unite the city and the ocean beach, but they opposed the extension eastward farther than Stanyan, and later Baker street (where the entrance now is), because in their opinion, the cemeteries to the north could never be cut by a street" and the government reservation, they said, "obstructs traffic and the park, if extended cit wards, would be a further obstruction to cross-town travel." They had no

conception of a boulevard or park drive. It was either park or street in their view and hence the city lost the Panhandle extension at the time when it should have been made.

The Board of Supervisors were importuned in vain by certain sagacious citizens to carry the great park down to Yerba Buena park, where now stands the City Hall, but at a critical moment they lacked the necessary judgment and foresight. The press (see Bulletin of January 27, 1867) advocated a bell-shaped park comprising the ocean front on the west and extending like a "handle of the bell," by a broad avenue to Market and Larkin streets, where the city owned the Yerba Buena property.

Frederick Law Olmstead's report was before the Board at this time, but, except as to landscape features, it seems to have been ignored. One cornmittee refers to the "artificial way" proposed by him, meaning no doubt his treatment of Van Ness avenue, but it quotes approvingly from his report as follows, which is a justification for the Panhandle or Bell-handle extension of the park, citywards, in order to cultivate its convenient use and give it a worthy entrances park in truth stretching from the city to the sea: "The entrance to it (meaning any park) should be practicable and no great distance from that part of the town already built up; that it should extend in the direction in which the city is likely to advance or should be so arranged, that an agreeable extension can be readily made in that direction hereafter." (Municipal Reports 1867-68.)

What was Olmstead's plan? He did not possess the prevision of the future nor properly estimate the possible fertility of San Francisco's sandy soil, so he confined his recommendations to the region extending from the present German Hospital's lands, near Duboce Park, by way of Van Ness avenue to Fort Mason (Black Point). He parked Van Ness avenue and suggested a boulevard eastward on Eddy street as far as Market, and from Van Ness avenue and Eddy street diagonal avenues running to Yerba Buena Park and to Duboce Park (now so called), and in the valley at this point he recommended extensive park grounds. Van Ness avenue was to be widened to a width of 390 feet and parked and the center sunken for the creation of a sheltered mall 20 feet deep with sloping sides, crossed by artistic bridges. This feature was no doubt suggested by the winds of summer and he had mistakenly satisfied himself that sheltering trees could not be made to grow, as in other places. In the light of subsequent development this part of his report possesses curious interest. He says: "It must, I believe, be acknowledged, that neither in beauty of green sward, nor in great umbrageous trees, do these special conditions of the topography, soil, and climate of San Francisco allow us to hope that any pleasure-ground it can acquire will ever compare in the most distant degree with those of New York or London. There is not a full grown tree of beautiful proportions near San Francisco nor have I seen any young trees that promised fairly, except, perhaps, of a certain compact, clumpy form of evergreen, wholly wanting in grace and cheerfulness. It would not be wise nor safe to undertake to form a park upon any plan which assumed'ag'a cerfarritk that trees -which 'would delight the eye can be made to grow near San Francisco by any advantages whatever which it might be proposed to offer them. It is perhaps true that the certainty of failure remains to be proven, that success is not entirely out of the question, and it may be urged that experiments on a small scale should be set on foot at once, to determine the question for the benefit of future generations; but, however this may be, it is unquestionably certain that the success of such experiments cannot safely be taken for granted in any general scheme that may, at this time, be offered for the improvement of the city."

He adds San Francisco could form a park "peculiar to itself," but, of course, unlike others elsewhere. All of Mr. Olmstead's suggestions were excellent (excepting his misconception of the growth of trees in sandy soil and his sunken mall, predicated on this misconception), and if followed, as supplementary to the creation of Golden Gate Park, which he failed to suggest--a remarkable oversight--would have created and adorned an inner circle of drives-or perimeter of distribution-and, at a small expenditure of public funds, would have given to San Francisco the very improvements it craves for today-torty years later. The city has a great park--a possession to which he would have led the city ultimately-for he spoke of future expansion; but he dwelt particularly on the need of smaller parks, open spaces, parkways and ornamental avenues near the populous centers for the actual use and benefit of the people.

In spite of mistakes, unhappily made, San Francisco has grown, but it has grown on the original lines which had been laid down by the pioneers; the rectangular blocks on the hills have become fixed and difficult of modification; the great park, however, has developed into the finest pleasure-ground in the world, due not only to its careful cultivation but to its superb termination on the shores of the Pacific; the Presidio government reservation has become really an auxiliary park containing 1500 acres of forested lands overlooking the Golden Gate, and the city, by the recent acquisition of seven blocks, has united the two great bodies of land. By the issuance of seventeen million dollars of bonds in 1905 the only outstanding municipal indebtedness, the city is now about to acquire the following utilities: Hospital, \$1,000,000; Sewers, \$7,200,000; Schools, \$3,595,000; Street Pavements, \$1,621,000; jails, \$697,000; Library, site and building, \$1,647,000; Golden Gate Park and Presidio extension, \$330,000; Children's playgrounds, \$741,000; Mission Park, \$293,000.

All the improvements contemplated by this bond issue will accommodate themselves to the new plan of the city, which is contained in this volume.

The capacity of the city to borrow by the authorization of a bonded indebtedness, two thirds of its citizens voting

therefor, is fifteen per cent of the assessed value of all its property, which now (1906) is five hundred and twenty-four millions of dollars, which represents an increase of two hundred millions in the past decade. The limit of indebtedness, therefore, is about eighty millions with a possible decennial expansion of thirty millions. The city's population is estimated at nearly 500,000. The commercial and industrial greatness which had been predicted for San Francisco from the earliest times has been fulfilled, and, as in older communities, a love of the true and the beautiful, a craving for artistic betterments and a sense of public duty have succeeded the hard struggle to tame the wild earth, explore its secrets, raze the forest, build the city and command the sea.

San Francisco gave itself in 1900 a new charter, by which responsibility is fixed, power given, home rule assured and a limit of one dollar is established for taxation, exclusive, however, of provisions necessary for park maintenance and the interest and sinking funds for bonds-in other words, no limit is imposed for public improvements, but every safeguard is exacted against operating extravagance. Under this charter the bonds have been issued and declared valid by the courts.

In 1904, Daniel H. Burnham was invited by the Association for the Improvement and Adornment of San Francisco to prepare a plan, and, in September, 1905, he, ably assisted by Edward H. Bennett, completed it, and it was accepted by Mayor Eugene E. Schmitz, after formal ceremonies of presentation by Vice President Wm. Greer Harrison, at a special session of the Board of Supervisors, which gave it official recognition by ordering it printed as a municipal publication.

San Francisco, on account of its equable climate and its unparalleled natural advantages, located as it is, on bay and ocean, and seated upon many picturesque hills, is destined to be great not only commercially, but great artistically. Its peculiar metropolitan capacity to serve as a hospitable place of entertainment, yielding the greatest amount of comfort and of pleasure to its inhabitants, increasing their number and holding them by ties of interest and affection, has given it unique distinction.

In these later years the city has wisely become conscious of its former self-neglect, and a strong sentiment pervades the community that improvement and adornment should be bravely begun, first, by the adoption of a comprehensive plan, which has just been accomplished, and then, by putting its recommendations into effect. That is the work which is now before the citizens of San Francisco.

What the people have needed is an ideal with which to nourish their imagination and to give them a goal towards which to labor with confidence. That they have in the Burnham plan.

Acknowledgments

Acknowledgment for assistance in the preparation of the plan is due to John McLaren, Willis Polk, Arthur Brown, Jr., and B. J. S. Cahill.

Mr. McLaren's life work has been the creation and development of the parks of San Francisco. As one whose authority bears the greatest weight his suggestions have been cordially received and given the most serious consideration. Many of them have been incorporated in the plan; notably the treatment for the Great Highway, the acquisition of Glen Canyon and Potrero Hill as park lands, and the completion of one great artery, at least, leading on easy grades into San Mateo county.

Mr. Polk's sympathy with the whole project and his practical assistance throughout the course of the work have been greatly appreciated. Amongst his suggestions is that of a plaza at the foot of Market street, which has been incorporated as shown in the plan.

Mr. Brown's suggestions in the study of various architectural problems have proved of great value. Mr. Cahill's project for a Civic Center has had an important influence on the study of this part of the plan.

In regard to an approach to Golden Gate Park from the Mission, it is important to note that the solution arrived at coincides with the scheme previously studied by W. J. Cuthbertson.

To Messrs. Carl F. Gould, John Bakewell, Jr., C. E. Howard, John Koester, Louis Levy, H. H. Gutterson, James Magee and John Baur, who assisted in the preparation of the drawings, grateful acknowledgment is due, not only for the skilful manner in which the work was executed, but also for the interest and untiring devotion which brought it to a successful completion.

The maps used in the preparation of the plan were those published by Britton and Rey, compiled from official data, in 1904. The photographs of San Francisco, reproduced in the report, were made by 0. V. Lange. The printing and engraving were done by the Sunset Press.